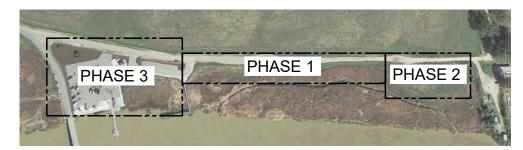
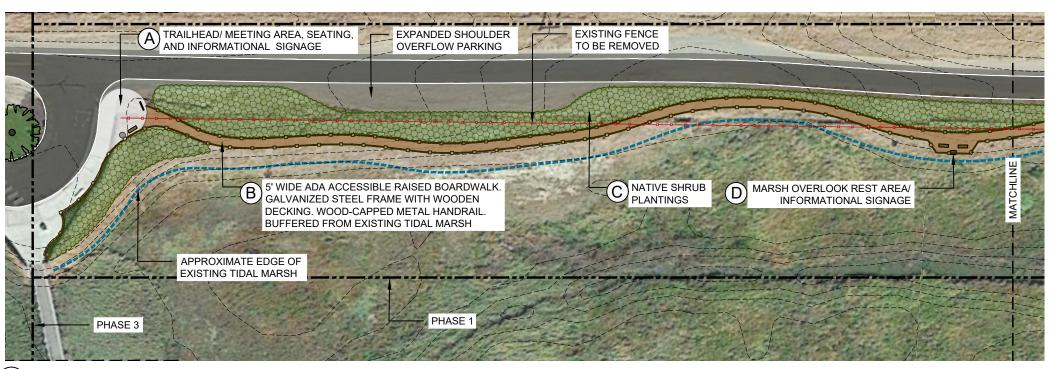


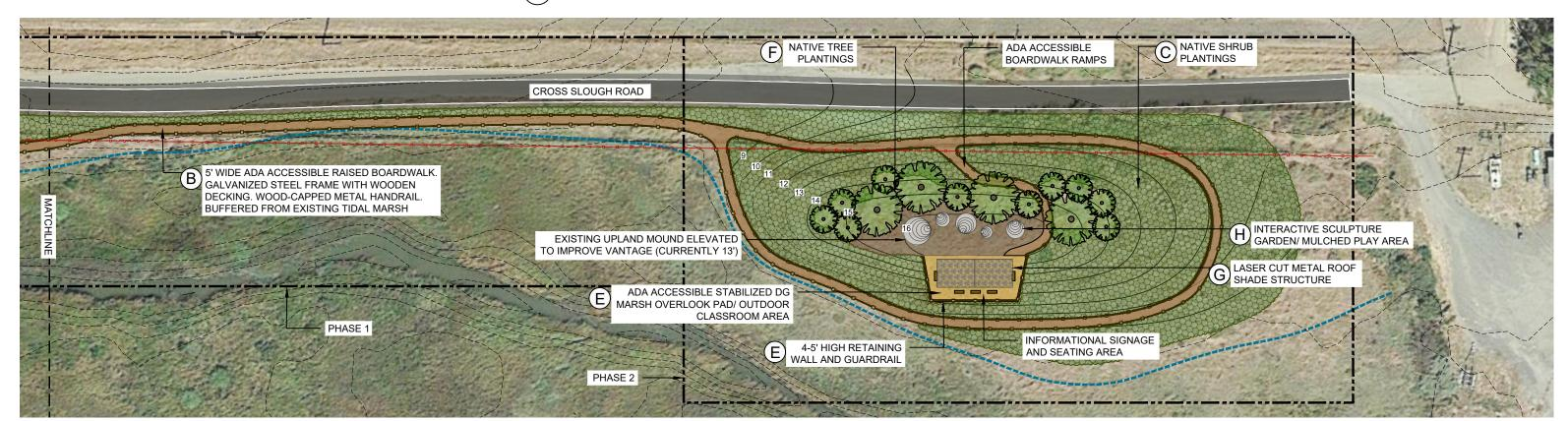
VIEWPORT KEY (1" = 400')



CONCEPTUAL PHASING PLAN (1" = 400')



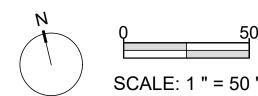
1) BOARDWALK TRAILHEAD



(2) BOARDWALK TURNAROUND/ OUTDOOR EDUCATION AREA

Belden's Landing Conceptual Trail Design

Solano County, CA



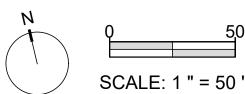




3 PICNIC AREA AND PARKING LOT IMPROVEMENTS

Belden's Landing Conceptual Parking Area Improvement Plan

Solano County, CA





Date: July 2022 Figure By: CHL Page 2 of 3







B ADA ACCESSIBLE BOARDWALK TRAIL



NATIVE SHRUB PLANTINGS



D BOARDWALK POP-OUT SEATING/ REST AREA



ADA ACCESSIBLE MARSH OVERLOOK PAD AND GUARDRAIL



(F) NATIVE TREE PLANTINGS



(G) LASER CUT METAL SHADE STRUCTURE



H) INTERACTIVE SCULPTURE GARDEN/ MULCHED PLAY AREA



1 LOW WOODEN RAIL FENCING



LASER CUT

12' X 12' METAL SHADE STRUCTURE



(J) ADA ACCESSIBLE COVERED PICNIC/ GRILL AREA

COMPOSITE PICNIC TABLES TO MATCH EXISTING

COLUMNS TO

PARK GRILI

MATCH "G"



