Appendix F: Phase I Environmental Site Assessment

# PHASE I ENVIRONMENTAL SITE ASSESSMENT UPDATE

SOLANO COUNTY FAIRGROUNDS VALLEJO, CALIFORNIA

# ORPORATED

#### Submitted to:

Mr. Jason R. Hade Michael Brandman Associates 2000 O Street, Suite 200 Sacramento, CA 95811

Prepared by: ENGEO Incorporated

October 26, 2011 Project No.8665.002.000 Phase 002

Copyright © 2011 By ENGEO Incorporated. This Document May Not Be Reproduced In Whole Or In Part By Any Means Whatsoever, Nor May It Be Quoted Or Excerpted Without The Express Written Consent Of ENGEO Incorporated

- Expect Excellence -



Project No. **8665.002.000 Phase 002** 

October 26, 2011

Mr. Jason R. Hade Michael Brandman Associates 2000 O Street, Suite 200 Sacramento, CA 95811

Subject: Solano County Fairgrounds

Vallejo, California

PHASE I ENVIRONMENTAL SITE ASSESSMENT UPDATE

Reference: ENGEO, Phase One Environmental Site Assessment (Draft), Solano County

Fairgrounds, Vallejo, California, May 1, 2009, Project No. 8665.000.000.

Dear Mr. Hade:

ENGEO has performed an update of the referenced May 2009 environmental site assessment report prepared for the subject property (Property), located in Vallejo, California. The attached report includes a description of the site assessment activities, along with ENGEO's findings, opinions, and conclusions regarding the Property.

We are pleased to be of service to you on this project. If you have any questions concerning the contents of our report, please contact us.

Sincerely,

**ENGEO** Incorporated

Shawn Munger, CHG

sm/bf/jf:update

Brian Flaherty, CEG

# **TABLE OF CONTENTS**

# Transmittal Letter

1.0	SIT	E DESCRIPTION	1
2.0	PRE	EVIOUS ENVIRONMENTAL REPORTS	1
3.0		PLEMENTAL RECORDS RESEARCH	
	3.1	FEDERAL ASTM STANDARD/SUPPLEMENTAL SOURCES	3
4.0	SIT	3.2.2 Other Properties	
	4.1 4.2 4.3	METHODOLOGYGENERAL SITE SETTING	6
5.0	COI	NCLUSIONS	8
6.0	LIM	IITATIONS AND UNIFORMITY OF CONDITIONS	9
APP	ENDI	X A – Environmental Data Resources, Radius Man Report	



#### 1.0 SITE DESCRIPTION

The Property is located at 900 Fairgrounds Drive in Vallejo, California. The Property is approximately 152 acres in area and is identified by Assessor's Parcel Number (APN) 0052-24-0560. The Property is currently occupied by the Solano County Fairgrounds. Improvements within the fairgrounds include a dirt horse racing track, a golf course, a parking lot, exhibit halls, and horse barns. Review of historical records indicates that the parcel was developed as a fairground between 1947 and 1951. Prior to 1947, the Property was undeveloped.

#### 2.0 PREVIOUS ENVIRONMENTAL REPORTS

In May 2009, ENGEO prepared a Phase I environmental site assessment for the Property. The scope of services of the Phase I included the following:

- A review of publicly available and practically reviewable standard local, state and federal environmental record sources.
- A review of publicly available and practically reviewable standard historical sources, aerial photographs, fire insurance maps and physical setting sources.
- A reconnaissance of the Property to review site use and current conditions. The reconnaissance was conducted to check for the storage, use, production or disposal of hazardous or potentially hazardous materials.
- Interviews with owners and public sector officials.
- Preparation of a report with findings and conclusions.

Based on the findings of this assessment, four Recognized Environmental Conditions (RECs) were identified for the Property.

- One 500-gallon above-ground gasoline storage tank and one 2,000-gallon underground gasoline storage tank were removed from the Property in approximately 1993. There is no readily available documentation of the removal of the tanks or evidence of soil sampling/analysis. We recommend that a soil and groundwater investigation be completed to determine if these tanks had leaked and if there are remnant soil impacts.
- A large quantity of fill material was placed within the Property. There is no documentation as to the origins of this fill. A portion of the fill was reportedly derived from construction along Interstate 80. We recommend that a soil investigation be completed to assess whether heavy metal or hydrocarbon-impacted soils were placed as fill within the Property.



- Eight crushed rock filled pits were observed along the western side of the eastern row of horse stables. The approximately 5-foot-deep pits, which are washing areas for horses, also can receive runoff from the area between the horse stalls. Shallow groundwater in the area ranges from 5 to 8 feet below the ground surface. We recommend that a groundwater investigation be completed to assess the potential for groundwater impairments.
- A pole-mounted transformer located within the southwestern area of the Property "boiled over" spilling cooling oil on the ground surface below. None of the stained soil was removed, and given the age of the transformer, it is possible that it contained PCB cooling oil. We recommend limited soil sampling with laboratory testing to determine if cooling oil containing PCBs was discharged to surface soils as described above.

Based on the review of regulatory databases and site reconnaissance, we present information on features of potential environmental concern that were either contained in the databases or observed on the Property. These features were not considered to be RECs. We briefly discuss each feature below:

- Each of the facilities located within the Property were constructed at a time when lead-based paints or asbestos-containing building materials may have been used during their construction. We recommend that a lead and asbestos survey be completed on these buildings prior to renovation or demolition.
- The transformers located within the Property were installed at a time when PCB-containing cooling oils were likely to be used. When these transformers are no longer in use, we recommend that they be collected for appropriate disposal.
- We identified an area of chemical storage located within the shop building in the corporation yard in the northeastern area of the Property. We also observed an area of stained soil within the corporation yard in the immediate vicinity of the garbage compactor. We recommend that the chemicals described above be collected for appropriate disposal when they are no longer of use. Additionally, we recommend that the surface soil staining be scarified for appropriate disposal and that confirmation soil sampling and laboratory analysis be completed to provide that an appropriate amount of impacted soil has been excavated.

#### 3.0 SUPPLEMENTAL RECORDS RESEARCH

Environmental Data Resources Inc. (EDR) performed a search of local, state, and federal agency databases regarding the subject parcel and known contaminated sites in the immediate vicinity. A list of databases searched and their corresponding search radii is presented in Appendix A.



#### 3.1 FEDERAL ASTM STANDARD/SUPPLEMENTAL SOURCES

#### 3.1.1 Subject Property

The Property is not listed on the Federal ASTM Standard or supplemental sources.

#### 3.1.2 Other Properties

The following facilities are listed on Federal ASTM Standard or supplemental sources:

<u>RCRA-SQG</u>: RCRAInfo is EPA's comprehensive information system, providing access to data supporting the Resource Conservation and Recovery Act (RCRA) of 1976 and the Hazardous and Solid Waste Amendments (HSWA) of 1984. The database includes selective information on sites that generate, transport, store, treat and/or dispose of hazardous waste as defined by the Resource Conservation and Recovery Act (RCRA). Small quantity generators (SQGs) generate between 100 kg and 1,000 kg of hazardous waste per month.

A review of the RCRA-SQG list, as provided by EDR and dated 06/15/2011, has revealed that there are two RCRA-SQG sites within approximately 0.25 mile of the target property.

TARGET STORE NO 0331 904 ADMIRAL CALLAGHAN TOYOTA OF VALLEJO 1001 ADMIRAL CALLAGHAN

#### 3.2 STATE ASTM STANDARD/SUPPLEMENTAL SOURCES

#### 3.2.1 Subject Property

The Property is listed on the following database(s) on State ASTM Standard or supplemental sources.

HIST UST: Historical UST Registered Database.

<u>CA FID UST</u>: The Facility Inventory Database contains active and inactive underground storage tank locations. The source is the State Water Resource Control Board.

<u>UST</u>: The Underground Storage Tank database contains registered USTs. USTs are regulated under Subtitle I of the Resource Conservation and Recovery Act (RCRA). The data come from the State Water Resources Control Board's Hazardous Substance Storage Container Database.

<u>HIST CORTESE</u>: The sites for the list are designated by the State Water Resource Control Board [LUST], the Integrated Waste Board [SWF/LS], and the Department of Toxic Substances Control [CALSITES].



<u>LUST</u>: The Leaking Underground Storage Tank Incident Reports contain an inventory of reported leaking underground storage tank incidents. The data come from the State Water Resources Control Board Leaking Underground Storage Tank Information System.

SWEEPS UST: Statewide Environmental Evaluation and Planning System. This underground storage tank listing was updated and maintained by a company contacted by the SWRCB in the early 1990s. The listing is no longer updated or maintained. The local agency is the contact for more information on a site on the SWEEPS list.

Based on a review of these database listings, two underground storage tanks appear to have been located within the Property. These tanks appear to have been removed in 1993 with the site status being listed as "case closed."

#### 3.2.2 Other Properties

The following database(s) include(s) facilities listed within the appropriate ASTM search distances of the Property on State ASTM Standard or supplemental sources.

<u>LUST</u>: The Leaking Underground Storage Tank Incident Reports contain an inventory of reported leaking underground storage tank incidents. The data come from the State Water Resources Control Board Leaking Underground Storage Tank Information System.

A review of the LUST list, as provided by EDR and dated 08/09/2011, has revealed that there are eight LUST sites within approximately 0.5 mile of the target property.

SIX FLAGS DISCOVERY KINGDOM 1001 F.	AIRGROUNDS DR
-------------------------------------	---------------

TOYOTA OF VALLEJO 1001 ADMIRAL CALLAGHAN

Status: Completed - Case Closed

AVERY GREENE MOTORS 800 ADMIRAL CALLAGHAN

Status: Completed - Case Closed

FAIRGROUNDS GAS STATION 1610 FAIRGROUNDS DR

TELL RENTALS 711 ADMRIAL CALLAGHAN

Status: Completed - Case Closed

CHEVRON 1610 FAIRGROUNDS DR

Status: Completed - Case Closed



<u>UST</u>: The Underground Storage Tank database contains registered USTs. USTs are regulated under Subtitle I of the Resource Conservation and Recovery Act (RCRA). The data come from the State Water Resources Control Board's Hazardous Substance Storage Container Database.

A review of the UST list, as provided by EDR and dated 08/09/2011, has revealed that there are three UST sites within approximately 0.25 mile of the target property.

CHEVRON FAIRGROUND TOYOTA OF VALLEJO STOP AND SAVE

10 SAGE ST 1001 ADMIRAL CALLAGHAN 501 FAIRGROUNDS DR

<u>CA FID UST</u>: The Facility Inventory Database contains active and inactive underground storage tank locations. The source is the State Water Resource Control Board. A review of the CA FID UST list, as provided by EDR and dated 10/31/1994, has revealed that there are two CA FID UST sites within approximately 0.25 mile of the target property.

TOYOTA OF VALLEJO DJ'S LIQUOR AND FOOD 1001 ADMIRAL CALLAGHAN 501 FAIRGROUNDS DR

<u>HIST UST</u>: Historical UST Registered Database. A review of the HIST UST list, as provided by EDR, and dated 10/15/1990 has revealed that there is one HIST UST site within approximately 0.25 mile of the target property.

FOOD AND LIQUOR 10

*501 FAIRGROUNDS DR* 

<u>SWEEPS UST</u>: Statewide Environmental Evaluation and Planning System. This underground storage tank listing was updated and maintained by a company contacted by the SWRCB in the early 1990s. The listing is no longer updated or maintained. The local agency is the contact for more information on a site on the SWEEPS list. A review of the SWEEPS UST list, as provided by EDR and dated 06/01/1994, has revealed that there are two SWEEPS UST sites within approximately 0.25 mile of the target property.

TOYOTA OF VALLEJO DJ'S LIQUOR AND FOOD 1001 ADMIRAL CALLAGHAN 501 FAIRGROUNDS DR

<u>HIST CORTESE</u>: The sites for the list are designated by the State Water Resource Control Board [LUST], the Integrated Waste Board [SWF/LS], and the Department of Toxic Substances Control [CALSITES]. A review of the HIST CORTESE list, as provided by EDR and dated 04/01/2001, has revealed that there are three HIST CORTESE sites within approximately 0.5 mile of the target property.

VALLEJO TOYOTA AVERY GREEN MOTORS CHEVRON 1001 ADMIRAL CALLAGHAN 800 ADMIRAL CALLAGHAN 1610 FAIRGROUNDS



<u>DRYCLEANERS</u>: A list of drycleaner-related facilities that have EPA ID numbers. These are facilities with certain SIC codes: power laundries, family and commercial; garment pressing and cleaners' agents; linen supply; coin-operated laundries and cleaning; drycleaning plants except rugs; carpet and upholstery cleaning; industrial launderers; laundry and garment services. A review of the DRYCLEANERS list, as provided by EDR, and dated 06/28/2011 has revealed that there is one DRYCLEANERS site within approximately 0.25 mile of the target property.

#### T & J CLEANERS

#### 950 ADMIRAL CALLAGHN

Based on the distances to the identified database sites, regional topographic gradient, and the EDR findings, it is unlikely that the above-stated database sites pose an environmental risk to the Property. Properties that are on the "Orphan Summary" list appear to be located beyond the ASTM recommended radius search criteria.

#### 4.0 SITE RECONNAISSANCE

#### 4.1 METHODOLOGY

ENGEO conducted a reconnaissance of the Property on September 26, 2011. The Property was viewed for hazardous materials storage, superficial staining or discoloration, debris, stressed vegetation, or other conditions that may be indicative of potential sources of soil or groundwater contamination. The site was also checked for evidence of fill/ventilation pipes, ground subsidence, or other evidence of existing or preexisting underground storage tanks.

#### 4.2 GENERAL SITE SETTING

The Property is currently utilized as the Solano County Fairgrounds. Within the grounds, multiple uses, both seasonal and year round are in place. Buildings currently in place include: administrative offices, a horse racing simulcast building, two general exhibit halls, storage buildings, conference center, maintenance building, a rock/gem club, a day care facility, a corporation yard, two livestock exhibit halls, an outdoor concert venue, RV parking, a horse race viewing facility, a dirt horse track, a 9-hole golf course, a horse screening building, locker rooms, restroom buildings, a small fire station, horse stables, gravel-covered parking areas, and paved parking areas.

#### 4.3 EXTERIOR OBSERVATIONS

<u>Hazardous Substances and Petroleum Products in Connection with Identified Uses.</u> Multiple 55-gallon drums, 5-gallon buckets, and other containers with hydraulic oil, motor oil, and used oils were observed within the vehicle maintenance building located in the corporation yard. Small areas of petroleum staining were observed on the concrete slab of the building. The bulk storage containers were each located within a secondary containment device.



<u>Storage Tanks</u>. A Convault above-ground fuel storage tank was observed at the south end of the horse racing track. This tank is reportedly 2,000 gallons in capacity and is partitioned for both gasoline and diesel fuel storage.

<u>Odors</u>. No odors indicative of hazardous materials or petroleum material impacts were noted at the time of the reconnaissance.

<u>Pools of Potentially Hazardous Liquid</u>. No pools of potentially hazardous liquid were observed within the Property at the time of our reconnaissance.

<u>Drums</u>. With the exception of the drums identified in the "Hazardous Substances and Petroleum Products in Connection with Identified Uses" section above and the drums used as garbage containers throughout the Property, no other storage drums were observed on the Property at the time of the reconnaissance.

<u>Hazardous Substance and Petroleum Product Containers</u>. With the exception of the materials identified in the "Hazardous Substances and Petroleum Products in Connection with Identified Uses" section above, no other hazardous substance and petroleum product containers were observed on the Property at the time of our reconnaissance.

<u>Polychlorinated Biphenyls (PCBs)</u>. Approximately 15 ground mounted transformers and 12 pole-mounted transformers were identified within the Property at the time of our reconnaissance. It is our understanding that most of these transformers were installed at a time when PCB-containing cooling oils would have been used. Some staining was noted on the ground surface at the base of several of the transformers.

<u>Pits, Ponds and Lagoons</u>. One small pond was observed within the southern area of the golf course. In addition, eight crushed rock filled pits are situated along the western side of the eastern row of horse stables.

<u>Stained Soil/Pavement</u>. An area of concrete and soil staining was observed adjacent to the garbage compactor located within the corporation yard at the northeastern corner of the Property.

<u>Stressed Vegetation</u>. No signs of stressed vegetation were observed on the Property at the time of our reconnaissance.

Solid Waste/Debris No disposal of solid waste was observed at the subject Property.

<u>Wastewater.</u> Multiple concrete-lined horse wash areas are located in the western area of the horse stalls. According to interviews conducted during the 2009 ESA, the fairgrounds operations manager indicated these features are plumbed to the local sanitary sewer. Additionally, eight crushed rock filled pits were observed along the western side of the eastern row of horse stables.



<u>Wells</u>. No wells were observed within the Property at the time of our reconnaissance. Four piezometers installed in April 2009 were previously observed, which were part of the preliminary geotechnical investigation of the Property. It is not clear if these piezometers remain onsite.

<u>Septic Systems</u>. No septic systems were found within the Property during our reconnaissance.

#### 5.0 CONCLUSIONS

The site reconnaissance and supplemental records review found evidence of potential soil or groundwater impairments associated with the use of the Property. A review of regulatory agency records and available databases did not identify contaminated facilities within the appropriate ASTM search distances that would be expected to affect the planned use of the Property.

Based on the findings of this assessment, four Recognized Environmental Conditions (RECs) were identified for the Property.

- One 500-gallon above-ground gasoline storage tank and one 2,000-gallon underground gasoline storage tank were removed from the Property in approximately 1993. There is no documentation of the removal, or evidence of soil sampling or laboratory analysis. We recommend that a soil investigation be completed to determine if these tanks had leaked and if there are remnant soil impacts.
- A large quantity of fill material was placed within the Property. There is no documentation as to the origins of this fill. A portion of the fill was reportedly derived from construction along Interstate 80. We recommend that a soil investigation be completed to assess whether heavy metal or hydrocarbon-impacted soils were placed as fill within the Property.
- Eight crushed rock filled pits were observed along the western side of the eastern row of horse stables. These approximately 5-foot-deep pits are washing areas for horses that also have the potential to receive runoff from the area between the horse stalls. Shallow groundwater in the area ranges from 5 to 8 feet below the ground surface. We recommend that a groundwater investigation be completed to assess potential impacts to shallow groundwater from animal waste washing into these pits.
- A pole-mounted transformer located within the southwestern area of the Property "boiled over" spilling cooling oil on the ground surface below. None of the stained soil was removed, and given the age of the transformer, it is possible that PCB-containing cooling oil was used.
   We recommend limited soil sampling and laboratory testing be completed to determine if PCB-containing cooling oil was discharged to surface soils as described above.



Based on the review of regulatory databases and the findings of the site reconnaissance, we present information on features of potential environmental concern that were either contained in the databases or observed on the Property. These features were not considered to be RECs. We briefly discuss each feature below:

- Each of the facilities situated within the Property were constructed at a time when lead-based paints or asbestos-containing building materials may have been used during their construction. We recommend that a lead and asbestos survey be completed on these buildings prior to renovation or demolition.
- The transformers located within the Property were installed at a time when PCB-containing cooling oils were likely to be used. When these transformers are no longer in use, we recommend that they be collected for appropriate disposal.
- An area of chemical storage was identified in the shop building within the corporation yard located in the northeastern area of the Property. We also observed an area of stained soil within the corporation yard in the immediate vicinity of the garbage compactor. We recommend that the chemicals described above be collected for appropriate disposal when they are no longer of use. Additionally, we recommend that the areas of surface soil staining be scarified for appropriate disposal and that confirmation soil sampling and laboratory analysis be completed to provide that an appropriate amount of impacted soil has been excavated.

#### 6.0 LIMITATIONS AND UNIFORMITY OF CONDITIONS

The recommendations and conclusions presented in this environmental site assessment update were based on the findings of the referenced report, along with supplemental record research, and a physical inspection of the Property. The findings of the report are based in part on contracted database research and personal communications. ENGEO assumes no liability for the validity of the materials relied upon in the preparation of this report.

The professional staff at ENGEO strives to perform its services in a proper and professional manner with reasonable care and competence but is not infallible. The recommendations and conclusions presented in this report were based on the findings of our study, which were developed solely from the contracted services.

This document must not be subject to unauthorized reuse; that is reuse without written authorization of ENGEO. Such authorization is essential because it requires ENGEO to evaluate the document's applicability given new circumstances, not the least of which is passage of time. The findings from a phase I environmental site assessment are typically valid for 180 days after completion of the report, particularly with regard to the regulatory database files. In some instances, the shelf life of the report can be less.



This phase I environmental site assessment update is not intended to represent a complete soil or groundwater characterization. This assessment does not define the depth or extent of soil or groundwater contamination. It is intended to provide an evaluation of potential environmental concerns associated with the use of the Property. A more extensive assessment that would include detailed subsurface exploration with laboratory testing of soil and groundwater samples could provide more definitive information concerning site-specific conditions. If additional assessment activities are considered for the Property and if other entities are retained to provide such services, ENGEO cannot be held responsible for any and all claims arising from or resulting from the performance of such services by other persons or entities, and from any and all claims arising or resulting from clarifications, adjustments, modifications, discrepancies or other changes necessary to reflect changed field or other conditions.

The assessment did not include an asbestos survey, an evaluation of lead-based paint, an inspection of light ballasts for PCBs, or a mold survey.

Visual observations referenced in this report are intended only to represent site conditions at the time that this report was prepared. ENGEO would not be aware of site contamination, such as dumping and/or accidental spillage that occurred subsequent to this report.

ENGEO has prepared this report for the exclusive use of our client, Michael Brandman Associates. It is recognized and agreed that ENGEO has assumed responsibility only for undertaking the study for the client. The responsibility for disclosures or reports to a third party and for remedial or mitigative action shall be solely that of the Client.

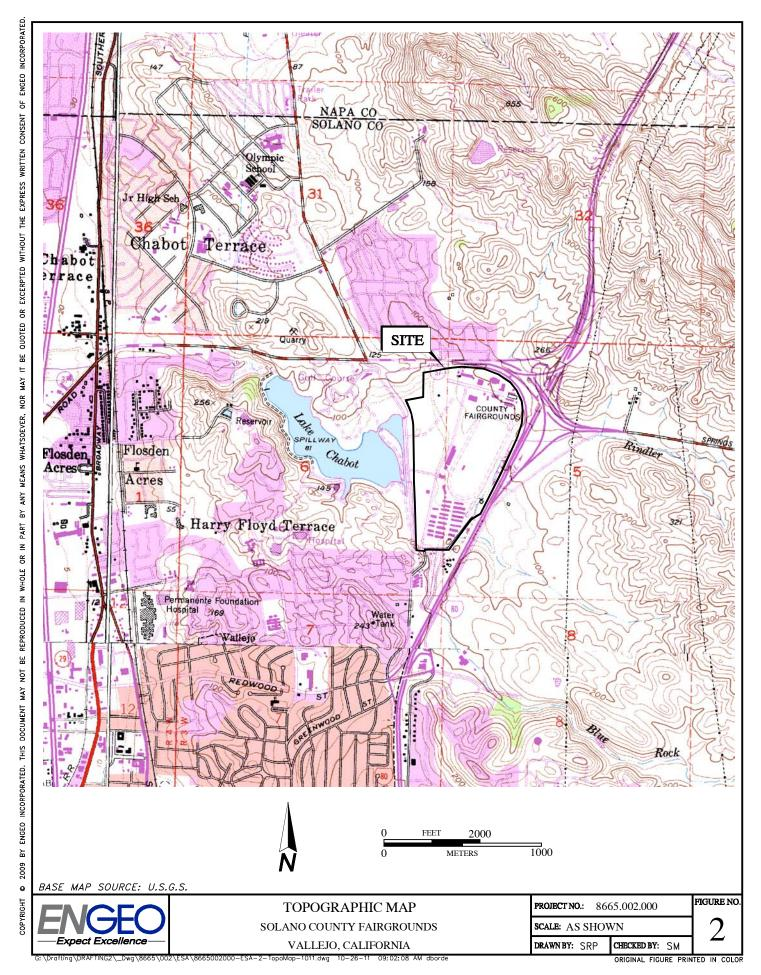


# LIST OF FIGURES

Figure 1 – Vicinity Map Figure 2 – Topographic Map







# **APPENDIX A**

# ENVIRONMENTAL DATA RESOURCES, INC.

**Radius Map Report** 







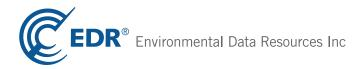
# **Solano County Fairgrounds**

900 Fairgrounds Drive Vallejo, CA 94589

Inquiry Number: 3181512.1s

October 07, 2011

# The EDR Radius Map™ Report



#### **TABLE OF CONTENTS**

SECTION	PAGE
Executive Summary	ES1
Overview Map.	<b>2</b>
Detail Map.	<b></b> 3
Map Findings Summary	4
Map Findings.	8
Orphan Summary	50
Government Records Searched/Data Currency Tracking	GR-1
GEOCHECK ADDENDUM	

**GeoCheck - Not Requested** 

Thank you for your business.
Please contact EDR at 1-800-352-0050 with any questions or comments.

#### **Disclaimer - Copyright and Trademark Notice**

This Report contains certain information obtained from a variety of public and other sources reasonably available to Environmental Data Resources, Inc. It cannot be concluded from this Report that coverage information for the target and surrounding properties does not exist from other sources. NO WARRANTY EXPRESSED OR IMPLIED, IS MADE WHATSOEVER IN CONNECTION WITH THIS REPORT. ENVIRONMENTAL DATA RESOURCES, INC. SPECIFICALLY DISCLAIMS THE MAKING OF ANY SUCH WARRANTIES, INCLUDING WITHOUT LIMITATION, MERCHANTABILITY OR FITNESS FOR A PARTICULAR USE OR PURPOSE. ALL RISK IS ASSUMED BY THE USER. IN NO EVENT SHALL ENVIRONMENTAL DATA RESOURCES, INC. BE LIABLE TO ANYONE, WHETHER ARISING OUT OF ERRORS OR OMISSIONS, NEGLIGENCE, ACCIDENT OR ANY OTHER CAUSE, FOR ANY LOSS OF DAMAGE, INCLUDING, WITHOUT LIMITATION, SPECIAL, INCIDENTAL, CONSEQUENTIAL, OR EXEMPLARY DAMAGES. ANY LIABILITY ON THE PART OF ENVIRONMENTAL DATA RESOURCES, INC. IS STRICTLY LIMITED TO A REFUND OF THE AMOUNT PAID FOR THIS REPORT. Purchaser accepts this Report "AS IS". Any analyses, estimates, ratings, environmental risk levels or risk codes provided in this Report are provided for illustrative purposes only, and are not intended to provide, nor should they be interpreted as providing any facts regarding, or prediction or forecast of, any environmental risk for any property. Only a Phase I Environmental Site Assessment performed by an environmental professional can provide information regarding the environmental risk for any property. Additionally, the information provided in this Report is not to be construed as legal advice.

Copyright 2011 by Environmental Data Resources, Inc. All rights reserved. Reproduction in any media or format, in whole or in part, of any report or map of Environmental Data Resources, Inc., or its affiliates, is prohibited without prior written permission.

EDR and its logos (including Sanborn and Sanborn Map) are trademarks of Environmental Data Resources, Inc. or its affiliates. All other trademarks used herein are the property of their respective owners.

A search of available environmental records was conducted by Environmental Data Resources, Inc (EDR). The report was designed to assist parties seeking to meet the search requirements of EPA's Standards and Practices for All Appropriate Inquiries (40 CFR Part 312), the ASTM Standard Practice for Environmental Site Assessments (E 1527-05) or custom requirements developed for the evaluation of environmental risk associated with a parcel of real estate.

#### TARGET PROPERTY INFORMATION

#### **ADDRESS**

900 FAIRGROUNDS DRIVE VALLEJO, CA 94589

#### **COORDINATES**

Latitude (North): 38.138300 - 38° 8' 17.9" Longitude (West): 122.230000 - 122° 13' 48.0"

Universal Tranverse Mercator: Zone 10 UTM X (Meters): 567478.9 UTM Y (Meters): 4221234.0

Elevation: 85 ft. above sea level

#### USGS TOPOGRAPHIC MAP ASSOCIATED WITH TARGET PROPERTY

Target Property Map: 38122-B2 CORDELIA, CA

Most Recent Revision: 1980

#### **AERIAL PHOTOGRAPHY IN THIS REPORT**

Portions of Photo from: 2006, 2005 Source: USDA

#### TARGET PROPERTY SEARCH RESULTS

The target property was identified in the following records. For more information on this property see page 8 of the attached EDR Radius Map report:

Database(s)	EPA ID
HIST UST	N/A
CA FID UST	N/A
UST	N/A
HIST CORTESE LUST Status: Completed - Case Closed	N/A
	HIST UST  CA FID UST  UST  HIST CORTESE LUST

#### **DATABASES WITH NO MAPPED SITES**

No mapped sites were found in EDR's search of available ("reasonably ascertainable ") government records either on the target property or within the search radius around the target property for the following databases:

#### STANDARD ENVIRONMENTAL RECORDS

Federal NPL site list	
NPL	National Priority List
Proposed NPL	Proposed National Priority List Sites
NPL LIENS	Federal Superfund Liens
Federal Delisted NPL site lis	st
Delisted NPL	National Priority List Deletions
Federal CERCLIS list	
	. Comprehensive Environmental Response, Compensation, and Liability Information System
FEDERAL FACILITY	Federal Facility Site Information listing
Federal CERCLIS NFRAP si	te List
CERC-NFRAP	. CERCLIS No Further Remedial Action Planned
Federal RCRA CORRACTS	facilities list
CORRACTS	Corrective Action Report
Federal RCRA non-CORRA	CTS TSD facilities list
RCRA-TSDF	RCRA - Treatment, Storage and Disposal
Federal RCRA generators li	st
RCRA-LQG	RCRA - Large Quantity Generators
	RCRA - Conditionally Exempt Small Quantity Generator
Federal institutional control	s / engineering controls registries
US ENG CONTROLS	. Engineering Controls Sites List
US INST CONTROL	Sites with Institutional Controls
Federal ERNS list	
ERNS	Emergency Response Notification System
State- and tribal - equivalen	t NPL
RESPONSE	State Response Sites

State- and tribal - equivalent CERCLIS

ENVIROSTOR..... EnviroStor Database

State and tribal landfill and/or solid waste disposal site lists

SWF/LF..... Solid Waste Information System

State and tribal leaking storage tank lists

SLIC...... Statewide SLIC Cases

INDIAN LUST..... Leaking Underground Storage Tanks on Indian Land

State and tribal registered storage tank lists

AST..... Aboveground Petroleum Storage Tank Facilities INDIAN UST...... Underground Storage Tanks on Indian Land

FEMA UST..... Underground Storage Tank Listing

State and tribal voluntary cleanup sites

..... Voluntary Cleanup Program Properties

INDIAN VCP..... Voluntary Cleanup Priority Listing

ADDITIONAL ENVIRONMENTAL RECORDS

Local Brownfield lists

US BROWNFIELDS..... A Listing of Brownfields Sites

Local Lists of Landfill / Solid Waste Disposal Sites

DEBRIS REGION 9...... Torres Martinez Reservation Illegal Dump Site Locations

ODI\_\_\_\_\_Open Dump Inventory
WMUDS/SWAT\_\_\_\_\_\_Waste Management Unit Database

SWRCY..... Recycler Database

HAULERS..... Registered Waste Tire Haulers Listing

INDIAN ODI...... Report on the Status of Open Dumps on Indian Lands

Local Lists of Hazardous waste / Contaminated Sites

US CDL..... Clandestine Drug Labs

HIST Cal-Sites Database

SCH..... School Property Evaluation Program

Toxic Pits Cleanup Act Sites

CDL..... Clandestine Drug Labs

US HIST CDL..... National Clandestine Laboratory Register

Local Land Records

LIENS 2..... CERCLA Lien Information

LUCIS.....Land Use Control Information System

LIENS..... Environmental Liens Listing

DEED...... Deed Restriction Listing

#### Records of Emergency Release Reports

HMIRS..... Hazardous Materials Information Reporting System CHMIRS..... California Hazardous Material Incident Report System

LDS...... Land Disposal Sites Listing MCS...... Military Cleanup Sites Listing

#### Other Ascertainable Records

RCRA-NonGen\_\_\_\_\_\_RCRA - Non Generators
DOT OPS\_\_\_\_\_\_Incident and Accident Data
DOD\_\_\_\_\_\_\_Department of Defense Sites
FUDS\_\_\_\_\_\_Formerly Used Defense Sites

CONSENT...... Superfund (CERCLA) Consent Decrees

TRIS...... Toxic Chemical Release Inventory System

TSCA..... Toxic Substances Control Act

Act)/TSCA (Toxic Substances Control Act)

HIST FTTS..... FIFRA/TSCA Tracking System Administrative Case Listing

SSTS..... Section 7 Tracking Systems

ICIS..... Integrated Compliance Information System

FINDS Facility Index System/Facility Registry System
RAATS RCRA Administrative Action Tracking System

CA BOND EXP. PLAN...... Bond Expenditure Plan WDS...... Waste Discharge System NPDES....... NPDES Permits Listing

Notify 65..... Proposition 65 Records

WIP..... Well Investigation Program Case List

ENF...... Enforcement Action Listing HAZNET...... Facility and Manifest Data EMI...... Emissions Inventory Data INDIAN RESERV...... Indian Reservations

SCRD DRYCLEANERS...... State Coalition for Remediation of Drycleaners Listing

COAL ASH DOE...... Sleam-Electric Plan Operation Data

COAL ASH EPA..... Coal Combustion Residues Surface Impoundments List HWT...... Registered Hazardous Waste Transporter Database

#### EDR PROPRIETARY RECORDS

#### **EDR Proprietary Records**

Manufactured Gas Plants..... EDR Proprietary Manufactured Gas Plants

EDR Historical Auto Stations... EDR Proprietary Historic Gas Stations EDR Historical Cleaners...... EDR Proprietary Historic Dry Cleaners

#### **SURROUNDING SITES: SEARCH RESULTS**

Surrounding sites were identified in the following databases.

Elevations have been determined from the USGS Digital Elevation Model and should be evaluated on a relative (not an absolute) basis. Relative elevation information between sites of close proximity should be field verified. Sites with an elevation equal to or higher than the target property have been differentiated below from sites with an elevation lower than the target property.

Page numbers and map identification numbers refer to the EDR Radius Map report where detailed data on individual sites can be reviewed.

Sites listed in **bold italics** are in multiple databases.

Unmappable (orphan) sites are not considered in the foregoing analysis.

#### STANDARD ENVIRONMENTAL RECORDS

#### Federal RCRA generators list

RCRA-SQG: RCRAInfo is EPA's comprehensive information system, providing access to data supporting the Resource Conservation and Recovery Act (RCRA) of 1976 and the Hazardous and Solid Waste Amendments (HSWA) of 1984. The database includes selective information on sites which generate, transport, store, treat and/or dispose of hazardous waste as defined by the Resource Conservation and Recovery Act (RCRA). Small quantity generators (SQGs) generate between 100 kg and 1,000 kg of hazardous waste per month.

A review of the RCRA-SQG list, as provided by EDR, and dated 06/15/2011 has revealed that there are 2 RCRA-SQG sites within approximately 0.25 miles of the target property.

Equal/Higher Elevation	Address	Direction / Distance	Map ID	Page
TARGET STORE NO 0331	904 ADMIRAL CALLAGHAN L	S 1/8 - 1/4 (0.151 mi.)	8	19
TOYOTA OF VALLEJO	1001 ADMIRAL CALLAGHAN	ESE 1/8 - 1/4 (0.162 mi.)	B11	24

#### State and tribal leaking storage tank lists

LUST: The Leaking Underground Storage Tank Incident Reports contain an inventory of reported leaking underground storage tank incidents. The data come from the State Water Resources Control Board Leaking Underground Storage Tank Information System.

A review of the LUST list, as provided by EDR, and dated 08/09/2011 has revealed that there are 8 LUST sites within approximately 0.5 miles of the target property.

Equal/Higher Elevation	Address	Direction / Distance	Map ID	Page
SIX FLAGS DISCOVERY KINGDOM	1001 FAIRGROUNDS DR	NW 0 - 1/8 (0.092 mi.)	6	12
TOYOTA OF VALLEJO	1001 ADMIRAL CALLAGHAN	ESE 1/8 - 1/4 (0.162 mi.)	B10	21
TOYOTA OF VALLEJO Status: Completed - Case Closed	1001 ADMIRAL CALLAGHAN	ESE 1/8 - 1/4 (0.162 mi.)	B12	27
AVERY GREENE MOTORS Status: Completed - Case Closed	800 ADMIRAL CALLAGHAN L	. S 1/4 - 1/2 (0.326 mi.)	D16	34

<b>Equal/Higher Elevation</b>	Address	Direction / Distance	Map ID	Page
FAIRGROUNDS GAS STATION TELL RENTALS INC	1610 FAIRGROUNDS DR <b>711 ADMIRAL CALLAGHAN I</b>	NW 1/4 - 1/2 (0.449 mi.)	E18 <b>F19</b>	46 <b>46</b>
TELL RENTALS Status: Completed - Case Closed	711 ADMRIAL CALLAGHAN L	' '	F20	47
CHEVRON Status: Completed - Case Closed	1610 FAIRGROUNDS	NW 1/4 - 1/2 (0.452 mi.)	E21	48

#### State and tribal registered storage tank lists

UST: The Underground Storage Tank database contains registered USTs. USTs are regulated under Subtitle I of the Resource Conservation and Recovery Act (RCRA). The data come from the State Water Resources Control Board's Hazardous Substance Storage Container Database.

A review of the UST list, as provided by EDR, and dated 08/09/2011 has revealed that there are 3 UST sites within approximately 0.25 miles of the target property.

Equal/Higher Elevation	Address	Direction / Distance	Map ID	Page
CHEVRON FAIRGROUND	10 SAGE ST	N 0 - 1/8 (0.054 mi.)	5	11
TOYOTA OF VALLEJO	1001 ADMIRAL CALLAGHAN	ESE 1/8 - 1/4 (0.162 mi.)	B10	21
STOP AND SAVE	501 FAIRGROUNDS DR	S 1/8 - 1/4 (0.178 mi.)	C13	31

#### ADDITIONAL ENVIRONMENTAL RECORDS

#### Local Lists of Registered Storage Tanks

CA FID UST: The Facility Inventory Database contains active and inactive underground storage tank locations. The source is the State Water Resource Control Board.

A review of the CA FID UST list, as provided by EDR, and dated 10/31/1994 has revealed that there are 2 CA FID UST sites within approximately 0.25 miles of the target property.

Equal/Higher Elevation	Address	Direction / Distance	Map ID	Page
TOYOTA OF VALLEJO	1001 ADMIRAL CALLAGHAN	ESE 1/8 - 1/4 (0.162 mi.)	B12	27
DJ'S LIQUOR AND FOOD	501 FAIRGROUNDS DR	S 1/8 - 1/4 (0.182 mi.)	C15	33

HIST UST: Historical UST Registered Database.

A review of the HIST UST list, as provided by EDR, and dated 10/15/1990 has revealed that there is 1 HIST UST site within approximately 0.25 miles of the target property.

Equal/Higher Elevation	Address	Direction / Distance	Map ID	Page
FOOD AND LIQUOR 10	501 FAIRGROUNDS DR	S 1/8 - 1/4 (0.182 mi.)	C14	32

SWEEPS UST: Statewide Environmental Evaluation and Planning System. This underground storage tank listing was updated and maintained by a company contacted by the SWRCB in the early 1990's. The listing is no longer updated or maintained. The local agency is the contact for more information on a site on the SWEEPS list.

A review of the SWEEPS UST list, as provided by EDR, and dated 06/01/1994 has revealed that there are 2 SWEEPS UST sites within approximately 0.25 miles of the target property.

Equal/Higher Elevation	Address	Direction / Distance	Map ID	Page
TOYOTA OF VALLEJO	1001 ADMIRAL CALLAGHAN	ESE 1/8 - 1/4 (0.162 mi.)	B12	27
DJ'S LIQUOR AND FOOD	501 FAIRGROUNDS DR	S 1/8 - 1/4 (0.182 mi.)	C15	33

#### Other Ascertainable Records

HIST CORTESE: The sites for the list are designated by the State Water Resource Control Board [LUST], the Integrated Waste Board [SWF/LS], and the Department of Toxic Substances Control [CALSITES].

A review of the HIST CORTESE list, as provided by EDR, and dated 04/01/2001 has revealed that there are 3 HIST CORTESE sites within approximately 0.5 miles of the target property.

Equal/Higher Elevation	Address	Direction / Distance	Map ID	Page
VALLEJO TOYOTA	1001 ADMIRAL CALLAGHAN	ESE 1/8 - 1/4 (0.162 mi.)	B9	21
AVERY GREEN MOTORS	800 ADMIRAL CALLAGHAN I	L S 1/4 - 1/2 (0.326 mi.)	D17	43
CHEVRON	1610 FAIRGROUNDS	NW 1/4 - 1/2 (0.452 mi.)	E21	48

DRYCLEANERS: A list of drycleaner related facilities that have EPA ID numbers. These are facilities with certain SIC codes: power laundries, family and commercial; garment pressing and cleaners' agents; linen supply; coin-operated laundries and cleaning; drycleaning plants except rugs; carpet and upholster cleaning; industrial launderers; laundry and garment services.

A review of the DRYCLEANERS list, as provided by EDR, and dated 06/28/2011 has revealed that there is 1 DRYCLEANERS site within approximately 0.25 miles of the target property.

Equal/Higher Elevation	Address	<b>Direction / Distance</b>	Map ID	Page
T & J CLEANERS	950 ADMIRAL CALLAGHN L	.N SE 0 - 1/8 (0.103 mi.)	7	14

Due to poor or inadequate address information, the following sites were not mapped. Count: 12 records.

Site Name	Database(s)
-----------	-------------

SOLANO COUNTY STORM WATER FORMER SIGNAL/STANDARD OIL **AVILLA RANCH** 

UNOCAL

SUTTER SOLANO MEDICAL CTR 6 FLAGS DISCOVERY KINGDOM

**SOLANO COUNTY** 

NAPA COUNTY - ENVIRONMENTAL MGMT SOLANO COUNTY/EMERGENCY RESPONSE O

**CALTRANS DIST 4** 

MARINE WORLD PARKWAY

CALIFORNIA IRON WORKS/CALTRANS

NPDES, WDS

LUST UST

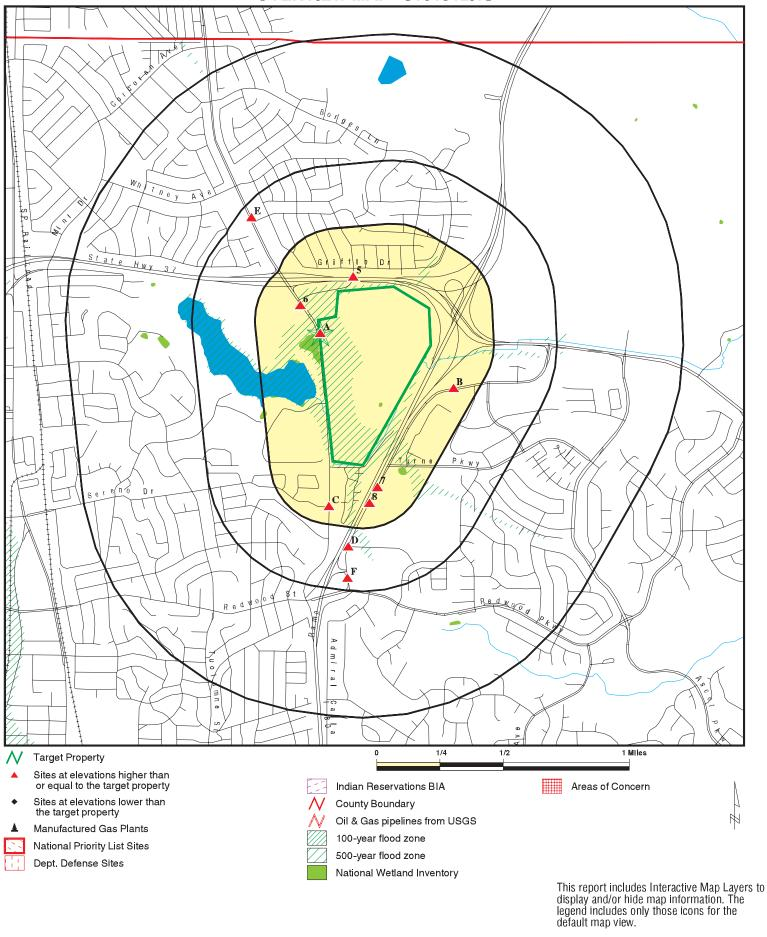
FINDS, UST

AST **AST** AST **HAZNET** HAZNET RCRA-SQG

RCRA-SQG, FINDS

CA BOND EXP. PLAN

## **OVERVIEW MAP - 3181512.1s**



LAT/LONG: 38.1383 / 122.2300 DATE: October 07, 2011 4:21 pm

SITE NAME:

ADDRESS:

Solano County Fairgrounds

900 Fairgrounds Drive

Vallejo ČA 94589

Copyright © 2011 EDR, Inc. © 2010 Tele Atlas Rel. 07/2009.

Shawn Munger

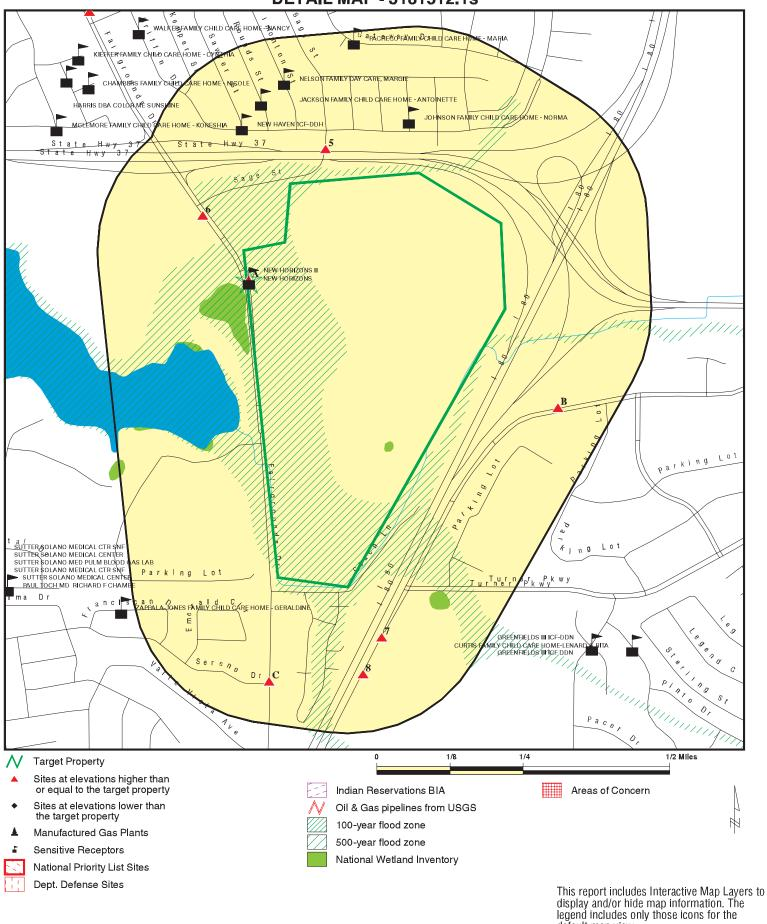
3181512.1s

Engeo

CLIENT: CONTACT:

INQUIRY #:

#### **DETAIL MAP - 3181512.1s**



SITE NAME: Solano County Fairgrounds
ADDRESS: 900 Fairgrounds Drive
Vallejo CA 94589
LAT/LONG: 38.1383 / 122.2300

CLIENT: Engeo
CONTACT: Shawn Munger
INQUIRY #: 3181512.1s
DATE: October 07, 2011 4:23 pm

default map view.

Database	Target Property	Search Distance (Miles)	< 1/8	1/8 - 1/4	1/4 - 1/2	1/2 - 1	> 1	Total Plotted	
STANDARD ENVIRONMEN	TAL RECORDS								
Federal NPL site list									
NPL Proposed NPL NPL LIENS		1.000 1.000 TP	0 0 NR	0 0 NR	0 0 NR	0 0 NR	NR NR NR	0 0 0	
Federal Delisted NPL sit	te list								
Delisted NPL		1.000	0	0	0	0	NR	0	
Federal CERCLIS list									
CERCLIS FEDERAL FACILITY		0.500 1.000	0 0	0 0	0 0	NR 0	NR NR	0 0	
Federal CERCLIS NFRA	P site List								
CERC-NFRAP		0.500	0	0	0	NR	NR	0	
Federal RCRA CORRACTS facilities list									
CORRACTS		1.000	0	0	0	0	NR	0	
Federal RCRA non-COR	RACTS TSD f	acilities list							
RCRA-TSDF		0.500	0	0	0	NR	NR	0	
Federal RCRA generator	rs list								
RCRA-LQG RCRA-SQG RCRA-CESQG		0.250 0.250 0.250	0 0 0	0 2 0	NR NR NR	NR NR NR	NR NR NR	0 2 0	
Federal institutional cor engineering controls re									
US ENG CONTROLS US INST CONTROL		0.500 0.500	0 0	0 0	0 0	NR NR	NR NR	0 0	
Federal ERNS list									
ERNS		TP	NR	NR	NR	NR	NR	0	
State- and tribal - equiva	alent NPL								
RESPONSE		1.000	0	0	0	0	NR	0	
State- and tribal - equiva	alent CERCLIS	8							
ENVIROSTOR		1.000	0	0	0	0	NR	0	
State and tribal landfill and/or solid waste disposal site lists									
SWF/LF		0.500	0	0	0	NR	NR	0	
State and tribal leaking storage tank lists									
LUST SLIC	X	0.500 0.500	1 0	2 0	5 0	NR NR	NR NR	8 0	

Database	Target Property	Search Distance (Miles)	< 1/8	1/8 - 1/4	1/4 - 1/2	1/2 - 1	> 1	Total Plotted
INDIAN LUST		0.500	0	0	0	NR	NR	0
State and tribal registere	d storage tai	nk lists						
UST AST INDIAN UST FEMA UST	Х	0.250 0.250 0.250 0.250	1 0 0 0	2 0 0 0	NR NR NR NR	NR NR NR NR	NR NR NR NR	3 0 0
State and tribal voluntary	/ cleanup site	es						
VCP INDIAN VCP		0.500 0.500	0 0	0 0	0 0	NR NR	NR NR	0 0
ADDITIONAL ENVIRONMEN	TAL RECORDS	<u>s</u>						
Local Brownfield lists								
US BROWNFIELDS		0.500	0	0	0	NR	NR	0
Local Lists of Landfill / S Waste Disposal Sites	olid							
DEBRIS REGION 9 ODI WMUDS/SWAT SWRCY HAULERS INDIAN ODI		0.500 0.500 0.500 0.500 TP 0.500	0 0 0 0 NR 0	0 0 0 0 NR 0	0 0 0 0 NR 0	NR NR NR NR NR	NR NR NR NR NR	0 0 0 0 0
Local Lists of Hazardous Contaminated Sites	waste /							
US CDL HIST Cal-Sites SCH Toxic Pits CDL US HIST CDL		TP 1.000 0.250 1.000 TP TP	NR 0 0 0 NR NR	NR 0 0 0 NR NR	NR 0 NR 0 NR NR	NR 0 NR 0 NR NR	NR NR NR NR NR	0 0 0 0 0
Local Lists of Registered	l Storage Tar	nks						
CA FID UST HIST UST SWEEPS UST	X X X	0.250 0.250 0.250	0 0 0	2 1 2	NR NR NR	NR NR NR	NR NR NR	2 1 2
Local Land Records								
LIENS 2 LUCIS LIENS DEED		TP 0.500 TP 0.500	NR 0 NR 0	NR 0 NR 0	NR 0 NR 0	NR NR NR NR	NR NR NR NR	0 0 0 0
Records of Emergency Release Reports								
HMIRS CHMIRS LDS		TP TP TP	NR NR NR	NR NR NR	NR NR NR	NR NR NR	NR NR NR	0 0 0

MCS         TP         NR         NR         NR         NR         NR         NR         NR         NR         O           Other Ascertainable Records           RCRA-NonGen         0.250         0         0         NR         0         0         0         0         NR         0         0         0         NR         0         0         0         NR         NR         0         0         NR         NR         0         0         NR         NR         0         0         NR         NR	Database	Target Property	Search Distance (Miles)	< 1/8	1/8 - 1/4	1/4 - 1/2	1/2 - 1	<u>&gt; 1</u>	Total Plotted
RCRA-NonGen	MCS		TP	NR	NR	NR	NR	NR	0
DOT OPS	Other Ascertainable Reco	ords							
Manufactured Gas Plants         1.000         0         0         0         NR         0           EDR Historical Auto Stations         0.250         0         0         NR         NR         NR         0	RCRA-NonGen DOT OPS DOD FUDS CONSENT ROD UMTRA MINES TRIS TSCA FTTS HIST FTTS SSTS ICIS PADS MLTS RADINFO FINDS RAATS CA BOND EXP. PLAN WDS NPDES Cortese HIST CORTESE Notify 65 DRYCLEANERS WIP ENF HAZNET EMI INDIAN RESERV SCRD DRYCLEANERS PROC FINANCIAL ASSURANCE HWP PCB TRANSFORMER MWMP COAL ASH DOE COAL ASH EPA HWT	X	TP 1.000 1.000 1.000 1.000 0.500 0.250 TP	NOOOOORRRRRRRRRRRRNORROOO1ORRROORORORORO	NROOOOORRRRRRRRRRRRRORRO1000RRROOOROROROR	N O O O O O R R R R R R R R R R R R R R	NR O O O O RR R R R R R R R R R R R R R	NR R R R R R R R R R R R R R R R R R R	0 0 0 0 0 0 0 0 0 0 0 0 0 0 0 0 0 0 0
	Manufactured Gas Plants EDR Historical Auto Station		0.250	0	0	NR	NR	NR	0

Search

NOTES:

TP = Target Property

NR = Not Requested at this Search Distance

Sites may be listed in more than one database

Map ID MAP FINDINGS

Direction Distance

Distance EDR ID Number Elevation Site EDR ID Number Database(s) EPA ID Number

A1 SOLANO COUNTY FAIR HIST UST U001598857
Target 900 FAIRGROUNDS DR N/A

VALLEJO, CA 94590 Site 1 of 4 in cluster A

Actual: 85 ft.

**Property** 

HIST UST:

Region: STATE
Facility ID: 00000060171
Facility Type: Other
Other Type: COUNTY FAIR

Total Tanks: 0002

Contact Name: JOE POMODORO, SUPERVISOR

Telephone: 7076444401

Owner Name: SOLANO COUNTY FAIR ASSOCIATION

Owner Address: 900 FAIRGROUNDS DRIVE Owner City,St,Zip: VALLEJO, CA 94590

Tank Num: 001 Container Num: 1 Year Installed: 1970 00001000 Tank Capacity: PRODUCT Tank Used for: Type of Fuel: **REGULAR** Tank Construction: Not reported Leak Detection: None

Tank Num: 002 Container Num: 2

Year Installed: Not reported
Tank Capacity: 00000000
Tank Used for: PRODUCT
Type of Fuel: REGULAR
Tank Construction: Not reported
Leak Detection: None

A2 SOLANO COUNTY FAIRGROUNDS Target 900 FAIRGROUNDS DR

Property VALLEJO, CA 94590

Site 2 of 4 in cluster A

Actual: 85 ft.

CA FID UST: Facility ID:

UTNKA Regulated By: Regulated ID: 00060171 Cortese Code: Not reported SIC Code: Not reported Facility Phone: 7076444401 Not reported Mail To: P O BOX Mailing Address: Mailing Address 2: Not reported VALLEJO 94590 Mailing City, St, Zip: Contact: Not reported Contact Phone: Not reported Not reported DUNs Number: NPDES Number: Not reported Not reported EPA ID: Not reported Comments: Status: Active

48000587

CA FID UST

S101624228

N/A

MAP FINDINGS Map ID

Direction Distance

**EDR ID Number** Elevation Site Database(s) **EPA ID Number** 

**A3** MCCORMACK HALL UST U003975782 **Target** 900 FAIRGROUNDS DR N/A

VALLEJO, CA 94590 **Property** 

Site 3 of 4 in cluster A

Actual: 85 ft.

SOLANO CO. UST:

10838 Facility Id: Facility Status: Inactive Facility Phone: 707-551-2014

Program: 23U

Inventory Number:

Inventory Type: Underground Storage Tank (1)

Inventory Description: Not reported

Permit Expire/Last service: CONSULTATION - PHONE/COUNTER

Last Service Date: 03/21/05

Inventory Number: 2

Inventory Type: Underground Storage Tank (1)

Inventory Description: Not reported Permit Expire/Last service: Not reported Last Service Date: Not reported

Α4 **SOLANO COUNTY FAIRGROUNDS** 

**Target** 

**Property** 

900 FAIRGROUNDS LUST N/A **VALLEJO, CA 94589 SWEEPS UST** 

Site 4 of 4 in cluster A

CORTESE: Actual:

85 ft. Region: CORTESE

Facility County Code: 48 **LTNKA** Reg By: 48-0227 Reg Id:

LUST:

Region: STATE Global Id: T0609500212 Latitude: 38.1317556 Longitude: -122.2293621 Case Type: LUST Cleanup Site Completed - Case Closed Status:

04/24/1998 Status Date:

SOLANO COUNTY LOP Lead Agency:

Case Worker:

SOLANO COUNTY LOP Local Agency:

RB Case Number: 48-0227 LOC Case Number: 10838 File Location: Not reported Potential Media Affect: Soil Potential Contaminants of Concern: Diesel Not reported Site History:

Click here to access the California GeoTracker records for this facility:

LUST:

T0609500212 Global Id:

Contact Type: Local Agency Caseworker HIST CORTESE

U003641241

Direction Distance

Elevation Site Database(s) EPA ID Number

# **SOLANO COUNTY FAIRGROUNDS (Continued)**

U003641241

**EDR ID Number** 

Contact Name: MISTY C. KALTREIDER Organization Name: SOLANO COUNTY LOP

Address: 675 TEXAS STREET, SUITE 5500

City: FAIRFIELD

Email: mkaltreider@solanocounty.com

Phone Number: 7077843311

Global Id: T0609500212

Contact Type: Regional Board Caseworker Contact Name: MARY ROSE CASSA

Organization Name: SAN FRANCISCO BAY RWQCB (REGION 2)

Address: 1515 CLAY STREET

City: OAKLAND

Email: mcassa@waterboards.ca.gov

Phone Number: 5106222447

LUST:

Global Id: T0609500212 Action Type: Other

 Date:
 1950-01-01 00:00:00

 Action:
 Leak Discovery

Global Id: T0609500212 Action Type: Other

 Date:
 1950-01-01 00:00:00

 Action:
 Leak Stopped

Global Id: T0609500212

Action Type: Other

Date: 1950-01-01 00:00:00

Action: Leak Reported

#### LUST REG 2:

Region: 2
Facility Id: 48-0227
Facility Status: Case Closed
Case Number: 10838
How Discovered: Tank Closure
Leak Cause: UNK
Leak Source: UNK

Date Leak Confirmed: 3/1/1993 Oversight Program: LUST

Prelim. Site Assesment Wokplan Submitted:
Preliminary Site Assesment Began:
Pollution Characterization Began:
Pollution Remediation Plan Submitted:
Date Remediation Action Underway:
Not reported

# SOLANO CO. LUST:

Region: SOLANO
Facility ID: 101632
Facility Status: Inactive
Facility Phone: Not reported

Program: 29S

Direction Distance

**EDR ID Number** Elevation Site Database(s) **EPA ID Number** 

# **SOLANO COUNTY FAIRGROUNDS (Continued)**

U003641241

Inventory Number:

General Site Mitigation (100) Inventory Type:

Inventory Description: Not reported Last service/permit exp: Not reported Last service date: Not reported

SWEEPS UST:

Status: Α Comp Number: 60171 Number: 5

Board Of Equalization: 44-027714 Ref Date: 12-11-89 Act Date: 12-11-89 Created Date: 02-29-88 Tank Status: Α Owner Tank Id:

Swrcb Tank Id: 48-087-060171-000001

Actv Date: 07-01-85 Capacity: 1000 M.V. FUEL Tank Use: Stg:

Content: **LEADED** Number Of Tanks:

Status: Comp Number: 60171 Number: 5

Board Of Equalization: 44-027714 Ref Date: 12-11-89 12-11-89 Act Date: Created Date: 02-29-88 Tank Status: Α Owner Tank Id:

48-087-060171-000002 Swrcb Tank Id:

07-01-85 Actv Date: Not reported Capacity: Tank Use: M.V. FUEL Stg: LEADED Content: Number Of Tanks: Not reported

North 10 SAGE ST

< 1/8 VALLEJO, CA 94590

0.054 mi. 285 ft.

5

SOLANO CO. UST: Relative:

Facility Id: 10060 Higher Facility Status: Active Actual: Facility Phone: 707-654-1944

93 ft. Program: 23U

**CHEVRON FAIRGROUND** 

Inventory Number: 1

Inventory Type: Gas Station - Retail (111) PREMIUM UNLEADED Inventory Description:

ROUTINE - INITIAL (INVENTORIED) 06/30/11, 06/30/11 Permit Expire/Last service:

UST

U003975795

N/A

Direction Distance

**EDR ID Number** Elevation Site Database(s) **EPA ID Number** 

**CHEVRON FAIRGROUND (Continued)** 

U003975795

Last Service Date: 05/24/11

Inventory Number: 2

Inventory Type: Gas Station - Retail (111) Inventory Description: **REGULAR UNLEADED** 

Permit Expire/Last service: ROUTINE - INITIAL (INVENTORIED) 06/30/11, 06/30/11

Last Service Date: 05/24/11

Inventory Number: 3

Inventory Type: Gas Station - Retail (111)

Inventory Description: DIESEL

Permit Expire/Last service: ROUTINE - INITIAL (INVENTORIED) 06/30/12, 06/30/12

Last Service Date: 05/24/11

SIX FLAGS DISCOVERY KINGDOM LUST S109431676 NW **1001 FAIRGROUNDS DR HAZNET** N/A **VALLEJO, CA 94589** 

< 1/8 0.092 mi. 487 ft.

SOLANO CO. LUST: Relative:

**SOLANO** Higher Region:

Facility ID: 10435 Actual: Facility Status: Inactive 98 ft. Facility Phone: 707-745-3640

Program: 29S Inventory Number:

Inventory Type: LOP - Closed Site (128)

Inventory Description: Not reported

Last service/permit exp: ISSUANCE OF A CLOSURE DOCUMENT

Last service date: 12/12/02

HAZNET:

Year: 2010

CAL000318198 Gepaid: **CHRIS FOX** Contact: Telephone: 7075565322 Mailing Name: Not reported

Mailing Address: 1001 FAIRGROUNDS DR Mailing City, St, Zip: VALLEJO, CA 945894001

Gen County: Not reported TSD EPA ID: CAT080014079 TSD County: Not reported

Waste Category: Unspecified organic liquid mixture

STORAGE, BULKING, AND/OR TRANSFER OFF SITE--NO TREATMENT/REOVERY Disposal Method:

(H010-H129) OR (H131-H135)

0.05 Tons: Facility County: Solano

Year: 2010

CAL000318198 Gepaid: Contact: **CHRIS FOX** Telephone: 7075565322 Mailing Name: Not reported

Mailing Address: 1001 FAIRGROUNDS DR

Direction Distance

Elevation Site Database(s) EPA ID Number

# SIX FLAGS DISCOVERY KINGDOM (Continued)

S109431676

**EDR ID Number** 

Mailing City, St, Zip: VALLEJO, CA 945894001

Gen County: Not reported
TSD EPA ID: CAT080014079
TSD County: Not reported

Waste Category: Unspecified organic liquid mixture

Disposal Method: STORAGE, BULKING, AND/OR TRANSFER OFF SITE--NO TREATMENT/REOVERY

(H010-H129) OR (H131-H135)

Tons: 0.075 Facility County: Solano

Year: 2010

Gepaid: CAL000318198
Contact: CHRIS FOX
Telephone: 7075565322
Mailing Name: Not reported

Mailing Address: 1001 FAIRGROUNDS DR Mailing City,St,Zip: VALLEJO, CA 945894001

Gen County: Not reported
TSD EPA ID: CAD980887418
TSD County: Not reported

Waste Category: Unspecified oil-containing waste

Disposal Method: STORAGE, BULKING, AND/OR TRANSFER OFF SITE--NO TREATMENT/REOVERY

(H010-H129) OR (H131-H135)

Tons: 2.085 Facility County: Solano

Year: 2010

Gepaid: CAL000318198
Contact: CHRIS FOX
Telephone: 7075565322
Mailing Name: Not reported

Mailing Address: 1001 FAIRGROUNDS DR Mailing City, St, Zip: VALLEJO, CA 945894001

Gen County: Not reported
TSD EPA ID: CAT000646117
TSD County: Not reported
Waste Category: Other organic solids

Disposal Method: LANDFILL OR SURFACE IMPOUNDMENT THAT WILL BE CLOSED AS LANDFILL (TO

INCLUDE ON-SITE TREATMENT AND/OR STABILIZATION)

Tons: 0.6 Facility County: Solano

Year: 2010

Gepaid: CAL000318198
Contact: CHRIS FOX
Telephone: 7075565322
Mailing Name: Not reported

Mailing Address: 1001 FAIRGROUNDS DR Mailing City,St,Zip: VALLEJO, CA 945894001

Gen County: Not reported
TSD EPA ID: CAD044003556
TSD County: Not reported

Waste Category: Unspecified oil-containing waste

Disposal Method: STORAGE, BULKING, AND/OR TRANSFER OFF SITE--NO TREATMENT/REOVERY

(H010-H129) OR (H131-H135)

Tons: 1.4595 Facility County: Solano

Direction Distance

Elevation Site Database(s) EPA ID Number

# SIX FLAGS DISCOVERY KINGDOM (Continued)

S109431676

**EDR ID Number** 

<u>Click this hyperlink</u> while viewing on your computer to access 20 additional CA\_HAZNET: record(s) in the EDR Site Report.

\_\_\_\_\_

7 T & J CLEANERS FINDS 1004440822
SE 950 ADMIRAL CALLAGHN LN DRYCLEANERS N/A

SE 950 ADMIRAL CALLAGHN LN DRYCLEANERS N/A < 1/8 VALLEJO, CA 94591 HAZNET
0.103 mi. EMI

546 ft.

Relative: FINDS:

Higher

Registry ID: 110001154198

Actual: 130 ft.

Environmental Interest/Information System

The NEI (National Emissions Inventory) database contains information on stationary and mobile sources that emit criteria air pollutants and their precursors, as well as hazardous air pollutants (HAPs).

DRYCLEANERS:

EPA Id: CAL000251794

NAICS Code: 81232

NAICS Description: Drycleaning and Laundry Services (except Coin-Operated)

SIC Code: 721

SIC Description: Power Laundries, Family and Commercial

Create Date: 5/9/2002 2:53:00 PM

Facility Active: No

Inactive Date: 6/30/2004 3:01:00 PM

Facility Addr2: Not reported Mailing Name: Not reported

Mailing Address: 950 ADMIRAL CALLAGHAN LN

Mailing Address 2: Not reported Mailing State: CA Mailing Zip: 94591

Owner Name: VALLEJO CORNER CLEANERS
Owner Address: 950 ADMIRAL CALLAGHAN LN

Owner Address 2: Not reported
Owner Telephone: 7076442512
Contact Name: CHUR SOON SHIN

Contact Address: 950 ADMIRAL CALLAGHAN LN

Contact Address 2: Not reported Contact Telephone: 7076442512

EPA Id: CAL000304584

NAICS Code: 81232

NAICS Description: Drycleaning and Laundry Services (except Coin-Operated)

SIC Code: 721

SIC Description: Power Laundries, Family and Commercial

Create Date: 3/20/2006 9:56:00 AM

Facility Active:

Inactive Date:

Facility Addr2:

Mailing Name:

Yes

Not reported

Not reported

Mailing Address: 950 ADMIRAL CALLAGHAN LN

Mailing Address 2: Not reported

Mailing State: CA

Mailing Zip: 945913680

Direction Distance

**EDR ID Number** Elevation Site Database(s) **EPA ID Number** 

#### T & J CLEANERS (Continued)

1004440822

Owner Name: JAE YUN

1111 MARIN AVE #8 Owner Address: Owner Address 2: Not reported

Owner Telephone: 5105583351 Contact Name: JAE YUN

950 ADMIRAL CALLAGHAN LN Contact Address:

Contact Address 2: Not reported Contact Telephone: 7676442512

HAZNET:

Year: 2002

Gepaid: CAL000251794 Contact: **CHUR SOON SHIN** Telephone: 7076442512 Mailing Name: Not reported

Mailing Address: 950 ADMIRAL CALLAGHAN LN

Mailing City,St,Zip: VALLEJO, CA 94591

Gen County: Solano TSD EPA ID: Not reported TSD County: Contra Costa

Off-specification, aged or surplus organics Waste Category:

Disposal Method: Not reported Tons: Not reported Facility County: Not reported

Year: 2002

Gepaid: CAL000251794 Contact: **CHUR SOON SHIN** Telephone: 7076442512

Not reported Mailing Name: Mailing Address: 950 ADMIRAL CALLAGHAN LN

Mailing City, St, Zip: VALLEJO, CA 94591

Gen County: Solano TSD EPA ID: Not reported Contra Costa TSD County:

Waste Category: Solids or sludges with halogenated organic compounds >= 1,000 Mg./L

Disposal Method: Not reported Tons: Not reported Not reported Facility County:

Year: 2002

Gepaid: CAL000251794 Contact: **CHUR SOON SHIN** Telephone: 7076442512 Mailing Name: Not reported

Mailing Address: 950 ADMIRAL CALLAGHAN LN

Mailing City, St, Zip: VALLEJO, CA 94591

Gen County: Solano TSD EPA ID: Not reported TSD County: Contra Costa

Waste Category: Liquids with halogenated organic compounds >= 1,000 Mg./L

Disposal Method: H01 Tons: 0.14 Facility County: Not reported

Year: 2002

Gepaid: CAL000251794

Direction Distance

**EDR ID Number** Elevation Site Database(s) **EPA ID Number** 

# T & J CLEANERS (Continued)

1004440822

**CHUR SOON SHIN** Contact: 7076442512 Telephone: Mailing Name: Not reported

Mailing Address: 950 ADMIRAL CALLAGHAN LN

Mailing City, St, Zip: VALLEJO, CA 94591

Gen County: Solano TSD EPA ID: Not reported Contra Costa TSD County:

Waste Category: Liquids with halogenated organic compounds >= 1,000 Mg./L

Disposal Method: Not reported Not reported Tons: Facility County: Not reported

EMI:

1990 Year: County Code: 48 Air Basin: SF Facility ID: 7731 Air District Name: ВА SIC Code: 7216

Air District Name: **BAY AREA AQMD** Community Health Air Pollution Info System: Not reported Consolidated Emission Reporting Rule: Not reported

Total Organic Hydrocarbon Gases Tons/Yr: Reactive Organic Gases Tons/Yr: 0 Carbon Monoxide Emissions Tons/Yr: 0 NOX - Oxides of Nitrogen Tons/Yr: 0 SOX - Oxides of Sulphur Tons/Yr: 0 Particulate Matter Tons/Yr: 0 Part. Matter 10 Micrometers & Smllr Tons/Yr:

Year: 1995 County Code: 48 Air Basin: SF Facility ID: 7731 Air District Name: ВА SIC Code: 7216

Air District Name: BAY AREA AQMD Not reported Community Health Air Pollution Info System: Consolidated Emission Reporting Rule: Not reported

Total Organic Hydrocarbon Gases Tons/Yr: Reactive Organic Gases Tons/Yr: 0 Carbon Monoxide Emissions Tons/Yr: 0 NOX - Oxides of Nitrogen Tons/Yr: 0 SOX - Oxides of Sulphur Tons/Yr: 0 Particulate Matter Tons/Yr: 0 Part. Matter 10 Micrometers & Smllr Tons/Yr:

1996 Year: County Code: 48 Air Basin: SF Facility ID: 7731 Air District Name: BA SIC Code: 7216

BAY AREA AQMD Air District Name: Community Health Air Pollution Info System: Not reported Consolidated Emission Reporting Rule: Not reported

Direction
Distance
Elevation

ance EDR ID Number ration Site Database(s) EPA ID Number

T & J CLEANERS (Continued)

1004440822

Total Organic Hydrocarbon Gases Tons/Yr: 0
Reactive Organic Gases Tons/Yr: 0
Carbon Monoxide Emissions Tons/Yr: 0
NOX - Oxides of Nitrogen Tons/Yr: 0
SOX - Oxides of Sulphur Tons/Yr: 0
Particulate Matter Tons/Yr: 0
Part. Matter 10 Micrometers & Smllr Tons/Yr: 0

 Year:
 1997

 County Code:
 48

 Air Basin:
 SF

 Facility ID:
 7731

 Air District Name:
 BA

 SIC Code:
 7216

Air District Name:

Community Health Air Pollution Info System:

Consolidated Emission Reporting Rule:

BAY AREA AQMD

Not reported

Not reported

Total Organic Hydrocarbon Gases Tons/Yr:

Reactive Organic Gases Tons/Yr:

Carbon Monoxide Emissions Tons/Yr:

NOX - Oxides of Nitrogen Tons/Yr:

SOX - Oxides of Sulphur Tons/Yr:

Particulate Matter Tons/Yr:

O

Part. Matter 10 Micrometers & Smllr Tons/Yr:

0

 Year:
 1998

 County Code:
 48

 Air Basin:
 SF

 Facility ID:
 7731

 Air District Name:
 BA

 SIC Code:
 7216

Air District Name:

Community Health Air Pollution Info System:
Consolidated Emission Reporting Rule:

BAY AREA AQMD
Not reported
Not reported

Total Organic Hydrocarbon Gases Tons/Yr: 0
Reactive Organic Gases Tons/Yr: 0
Carbon Monoxide Emissions Tons/Yr: 0
NOX - Oxides of Nitrogen Tons/Yr: 0
SOX - Oxides of Sulphur Tons/Yr: 0
Particulate Matter Tons/Yr: 0
Part. Matter 10 Micrometers & Smllr Tons/Yr: 0

 Year:
 1999

 County Code:
 48

 Air Basin:
 SF

 Facility ID:
 7731

 Air District Name:
 BA

 SIC Code:
 7216

Air District Name: BAY AREA AQMD
Community Health Air Pollution Info System: Not reported
Consolidated Emission Reporting Rule: Not reported

Total Organic Hydrocarbon Gases Tons/Yr: 0
Reactive Organic Gases Tons/Yr: 0
Carbon Monoxide Emissions Tons/Yr: 0
NOX - Oxides of Nitrogen Tons/Yr: 0
SOX - Oxides of Sulphur Tons/Yr: 0
Particulate Matter Tons/Yr: 0

Direction Distance Elevation

on Site Database(s) EPA ID Number

#### T & J CLEANERS (Continued)

1004440822

**EDR ID Number** 

Part. Matter 10 Micrometers & Smllr Tons/Yr: 0

 Year:
 2000

 County Code:
 48

 Air Basin:
 SF

 Facility ID:
 7731

 Air District Name:
 BA

 SIC Code:
 7216

Air District Name:

Community Health Air Pollution Info System:

Consolidated Emission Reporting Rule:

BAY AREA AQMD

Not reported

Not reported

Total Organic Hydrocarbon Gases Tons/Yr:

Reactive Organic Gases Tons/Yr:

Carbon Monoxide Emissions Tons/Yr:

NOX - Oxides of Nitrogen Tons/Yr:

SOX - Oxides of Sulphur Tons/Yr:

Particulate Matter Tons/Yr:

O Darticulate Matter Tons/Yr:

Part. Matter 10 Micrometers & Smllr Tons/Yr:

 Year:
 2001

 County Code:
 48

 Air Basin:
 SF

 Facility ID:
 13801

 Air District Name:
 BA

 SIC Code:
 7216

Air District Name:

Community Health Air Pollution Info System:

Consolidated Emission Reporting Rule:

Not reported

Not reported

Total Organic Hydrocarbon Gases Tons/Yr: 0
Reactive Organic Gases Tons/Yr: 0
Carbon Monoxide Emissions Tons/Yr: 0
NOX - Oxides of Nitrogen Tons/Yr: 0
SOX - Oxides of Sulphur Tons/Yr: 0
Particulate Matter Tons/Yr: 0
Part. Matter 10 Micrometers & Smllr Tons/Yr: 0

 Year:
 2002

 County Code:
 48

 Air Basin:
 SF

 Facility ID:
 13801

 Air District Name:
 BA

 SIC Code:
 7216

Air District Name: BAY AREA AQMD
Community Health Air Pollution Info System: Not reported
Consolidated Emission Reporting Rule: Not reported

Total Organic Hydrocarbon Gases Tons/Yr: 0
Reactive Organic Gases Tons/Yr: 0
Carbon Monoxide Emissions Tons/Yr: 0
NOX - Oxides of Nitrogen Tons/Yr: 0
SOX - Oxides of Sulphur Tons/Yr: 0
Particulate Matter Tons/Yr: 0
Part. Matter 10 Micrometers & Smllr Tons/Yr: 0

 Year:
 2003

 County Code:
 48

 Air Basin:
 SF

 Facility ID:
 13801

Direction Distance

Distance Elevation Site EDR ID Number

EDR ID Number

EPA ID Number

T & J CLEANERS (Continued) 1004440822

Air District Name: BA SIC Code: 7216

Air District Name:

Community Health Air Pollution Info System:

Consolidated Emission Reporting Rule:

BAY AREA AQMD

Not reported

Not reported

Total Organic Hydrocarbon Gases Tons/Yr: 0
Reactive Organic Gases Tons/Yr: 0
Carbon Monoxide Emissions Tons/Yr: 0
NOX - Oxides of Nitrogen Tons/Yr: 0
SOX - Oxides of Sulphur Tons/Yr: 0
Particulate Matter Tons/Yr: 0
Part. Matter 10 Micrometers & Smllr Tons/Yr: 0

8 TARGET STORE NO 0331 RCRA-SQG 1014465417
South 904 ADMIRAL CALLAGHAN LN CAR000218875

1/8-1/4 VALLEJO, CA 94591

0.151 mi. 797 ft.

108 ft.

Relative: RCRA-SQG:

Higher Date form received by agency: 04/11/2011

Facility name: TARGET STORE NO 0331

Actual: Facility address: 904 ADMIRAL CALLAGHAN LN

VALLEJO, CA 94591 CAR000218875

EPA ID: CAR000218875
Mailing address: PO BOX 111

MINNEAPOLIS, MN 55440-0111

Contact: MARK W SCHWARZE

Contact address: PO BOX 111

MINNEAPOLIS, MN 55440-0111

Contact country: US

Contact telephone: 800-587-2228

Contact email: CORPORATE.COMPLIANCE@TARGET.COM

EPA Region: 09

Classification: Small Small Quantity Generator

Description: Handler: generates more than 100 and less than 1000 kg of hazardous

waste during any calendar month and accumulates less than 6000 kg of hazardous waste at any time; or generates 100 kg or less of hazardous waste during any calendar month, and accumulates more than 1000 kg of

hazardous waste at any time

Owner/Operator Summary:

Owner/operator name: TARGET CORP
Owner/operator address: Not reported
Not reported
Owner/operator country: US

Owner/Operator telephone: Not reported
Legal status: Private
Owner/Operator Type: Operator
Owner/Op start date: 10/28/1987
Owner/Op end date: Not reported

Owner/operator name: TARGET CORP
Owner/operator address: PO BOX 111

MINNEAPOLIS, MN 55440

Owner/operator country: US

Owner/operator telephone: 800-587-2228

Direction Distance Elevation

tion Site Database(s) EPA ID Number

#### **TARGET STORE NO 0331 (Continued)**

1014465417

**EDR ID Number** 

Legal status: Private
Owner/Operator Type: Owner
Owner/Op start date: 10/28/1987
Owner/Op end date: Not reported

#### Handler Activities Summary:

U.S. importer of hazardous waste: No Mixed waste (haz. and radioactive): No Recycler of hazardous waste: No Transporter of hazardous waste: No Treater, storer or disposer of HW: No Underground injection activity: Nο On-site burner exemption: No Furnace exemption: No Used oil fuel burner: No Used oil processor: No User oil refiner: No Used oil fuel marketer to burner: No Used oil Specification marketer: No Used oil transfer facility: No Used oil transporter: No

#### Hazardous Waste Summary:

Waste code: D001

Waste name: IGNITABLE HAZARDOUS WASTES ARE THOSE WASTES WHICH HAVE A FLASHPOINT OF

LESS THAN 140 DEGREES FAHRENHEIT AS DETERMINED BY A PENSKY-MARTENS CLOSED CUP FLASH POINT TESTER. ANOTHER METHOD OF DETERMINING THE FLASH POINT OF A WASTE IS TO REVIEW THE MATERIAL SAFETY DATA SHEET, WHICH CAN BE OBTAINED FROM THE MANUFACTURER OR DISTRIBUTOR OF THE MATERIAL. LACQUER THINNER IS AN EXAMPLE OF A COMMONLY USED SOLVENT

WHICH WOULD BE CONSIDERED AS IGNITABLE HAZARDOUS WASTE.

Waste code: D002

Waste name: A WASTE WHICH HAS A PH OF LESS THAN 2 OR GREATER THAN 12.5 IS

CONSIDERED TO BE A CORROSIVE HAZARDOUS WASTE. SODIUM HYDROXIDE, A CAUSTIC SOLUTION WITH A HIGH PH, IS OFTEN USED BY INDUSTRIES TO CLEAN OR DEGREASE PARTS. HYDROCHLORIC ACID, A SOLUTION WITH A LOW PH, IS USED BY MANY INDUSTRIES TO CLEAN METAL PARTS PRIOR TO PAINTING. WHEN THESE CAUSTIC OR ACID SOLUTIONS BECOME CONTAMINATED AND MUST BE

DISPOSED, THE WASTE WOULD BE A CORROSIVE HAZARDOUS WASTE.

Waste code: D005 Waste name: BARIUM

Waste code: D008 Waste name: LEAD

Waste code: D009
Waste name: MERCURY

Waste code: D011
Waste name: SILVER

Waste code: D016 Waste name: 2.4-D

Direction Distance

**EDR ID Number** Elevation Site Database(s) **EPA ID Number** 

**TARGET STORE NO 0331 (Continued)** 

1014465417

Waste code: P001

2H-1-BENZOPYRAN-2-ONE, 4-HYDROXY-3-(3-OXO-1-PHENYLBUTYL)-, & SALTS, Waste name:

WHEN PRESENT AT CONCENTRATIONS GREATER THAN 0.3%

Waste code: P046

Waste name: BENZENEETHANAMINE, ALPHA, ALPHA-DIMETHYL-

Waste code:

NICOTINE, & SALTS Waste name:

Violation Status: No violations found

В9 **VALLEJO TOYOTA** HIST CORTESE \$103872559

**1001 ADMIRAL CALLAGHAN** N/A

1/8-1/4 VALLEJO, CA 94591

0.162 mi.

**ESE** 

Site 1 of 4 in cluster B 853 ft.

CORTESE: Relative:

CORTESE Higher Region:

Facility County Code: 48 Actual: Reg By: **LTNKA** 117 ft. Reg Id: 48-0335

**B10 TOYOTA OF VALLEJO** LUST U003895706

**ESE** 1001 ADMIRAL CALLAGHAN LN **UST** N/A 1/8-1/4 VALLEJO, CA 94591 **EMI** 

0.162 mi.

853 ft. Site 2 of 4 in cluster B

Relative:

SOLANO CO. LUST:

Region: Higher

Facility ID: 10638 Actual: Facility Status: Inactive 117 ft. Facility Phone: 707-552-4545

Program: 29S Inventory Number:

Inventory Type: LOP - Closed Site (128)

Inventory Description: Not reported

Last service/permit exp: ISSUANCE OF A CLOSURE DOCUMENT

**SOLANO** 

Last service date: 07/22/98

SOLANO CO. UST:

10638 Facility Id: Facility Status: Inactive Facility Phone: 707-552-4545

Program: 23U

Inventory Number: 1

Inventory Type: Underground Storage Tank (1)

Inventory Description: Not reported 09/30/98 Permit Expire/Last service: Last Service Date: Not reported

Inventory Number:

Inventory Type: Underground Storage Tank (1)

Direction Distance Elevation

tance EDR ID Number vation Site Database(s) EPA ID Number

# **TOYOTA OF VALLEJO (Continued)**

U003895706

Inventory Description: Not reported Permit Expire/Last service: 09/30/98
Last Service Date: Not reported

Inventory Number: 3

Inventory Type: Underground Storage Tank (1)

Inventory Description: Not reported Permit Expire/Last service: 09/30/98
Last Service Date: Not reported

Inventory Number: 4

Inventory Type: Underground Storage Tank (1)

Inventory Description: Not reported Permit Expire/Last service: 09/30/98
Last Service Date: Not reported

Inventory Number: 5

Inventory Type: Underground Storage Tank (1)

Inventory Description: Not reported Permit Expire/Last service: 09/30/98
Last Service Date: Not reported

EMI:

 Year:
 1999

 County Code:
 48

 Air Basin:
 SF

 Facility ID:
 12431

 Air District Name:
 BA

 SIC Code:
 5511

Air District Name: BAY AREA AQMD
Community Health Air Pollution Info System: Not reported
Consolidated Emission Reporting Rule: Not reported

Total Organic Hydrocarbon Gases Tons/Yr: 0
Reactive Organic Gases Tons/Yr: 0
Carbon Monoxide Emissions Tons/Yr: 0
NOX - Oxides of Nitrogen Tons/Yr: 0
SOX - Oxides of Sulphur Tons/Yr: 0
Particulate Matter Tons/Yr: 0
Part. Matter 10 Micrometers & Smllr Tons/Yr: 0

 Year:
 2000

 County Code:
 48

 Air Basin:
 SF

 Facility ID:
 12431

 Air District Name:
 BA

 SIC Code:
 5511

Air District Name: BAY AREA AQMD
Community Health Air Pollution Info System: Not reported
Consolidated Emission Reporting Rule: Not reported

Total Organic Hydrocarbon Gases Tons/Yr: 0
Reactive Organic Gases Tons/Yr: 0
Carbon Monoxide Emissions Tons/Yr: 0
NOX - Oxides of Nitrogen Tons/Yr: 0
SOX - Oxides of Sulphur Tons/Yr: 0

Direction
Distance
Elevation

Site Database(s) EPA ID Number

TOYOTA OF VALLEJO (Continued) U003895706

Particulate Matter Tons/Yr: 0
Part. Matter 10 Micrometers & Smllr Tons/Yr: 0

 Year:
 2001

 County Code:
 48

 Air Basin:
 SF

 Facility ID:
 12431

 Air District Name:
 BA

 SIC Code:
 5511

Air District Name: BAY AREA AQMD
Community Health Air Pollution Info System: Not reported
Consolidated Emission Reporting Rule: Not reported

Total Organic Hydrocarbon Gases Tons/Yr: 0
Reactive Organic Gases Tons/Yr: 0
Carbon Monoxide Emissions Tons/Yr: 0
NOX - Oxides of Nitrogen Tons/Yr: 0
SOX - Oxides of Sulphur Tons/Yr: 0
Particulate Matter Tons/Yr: 0
Part. Matter 10 Micrometers & Smllr Tons/Yr: 0

 Year:
 2002

 County Code:
 48

 Air Basin:
 SF

 Facility ID:
 12431

 Air District Name:
 BA

 SIC Code:
 5511

Air District Name:

Community Health Air Pollution Info System:

Consolidated Emission Reporting Rule:

BAY AREA AQMD

Not reported

Not reported

Total Organic Hydrocarbon Gases Tons/Yr: 0
Reactive Organic Gases Tons/Yr: 0
Carbon Monoxide Emissions Tons/Yr: 0
NOX - Oxides of Nitrogen Tons/Yr: 0
SOX - Oxides of Sulphur Tons/Yr: 0
Particulate Matter Tons/Yr: 0
Part. Matter 10 Micrometers & Smllr Tons/Yr: 0

 Year:
 2003

 County Code:
 48

 Air Basin:
 SF

 Facility ID:
 12431

 Air District Name:
 BA

 SIC Code:
 5511

Air District Name: BAY AREA AQMD
Community Health Air Pollution Info System: Not reported
Consolidated Emission Reporting Rule: Not reported

Total Organic Hydrocarbon Gases Tons/Yr: 0
Reactive Organic Gases Tons/Yr: 0
Carbon Monoxide Emissions Tons/Yr: 0
NOX - Oxides of Nitrogen Tons/Yr: 0
SOX - Oxides of Sulphur Tons/Yr: 0
Particulate Matter Tons/Yr: 0
Part. Matter 10 Micrometers & Smllr Tons/Yr: 0

**EDR ID Number** 

Direction Distance

**EDR ID Number** Elevation Site Database(s) **EPA ID Number** 

**B11 TOYOTA OF VALLEJO** RCRA-SQG 1000290770 **ESE 1001 ADMIRAL CALLAGHAN LANE** FINDS CAD981659154

VALLEJO, CA 94591 **HAZNET** 

1/8-1/4 0.162 mi.

853 ft. Site 3 of 4 in cluster B

RCRA-SQG: Relative:

Date form received by agency: 03/25/1992 Higher

Facility name: TOYOTA OF VALLEJO Actual: Facility address: 1001 ADMIRAL CALLAGHAN LN

117 ft. VALLEJO, CA 94591

> EPA ID: CAD981659154 DARRYL FONTANA Contact:

1001 ADMIRAL CALLAGHAN LN Contact address:

VALLEJO, CA 94591

Contact country:

Contact telephone: (707) 552-4545 Contact email: Not reported

EPA Region:

Classification: Small Small Quantity Generator

Description: Handler: generates more than 100 and less than 1000 kg of hazardous

waste during any calendar month and accumulates less than 6000 kg of hazardous waste at any time; or generates 100 kg or less of hazardous waste during any calendar month, and accumulates more than 1000 kg of

hazardous waste at any time

Owner/Operator Summary:

Owner/operator name: TOYOTA OF VALLEJO

Owner/operator address: 1001 ADMIRAL CALLAGHAN LN

VALLEJO, CA 94591

Owner/operator country: Not reported Owner/operator telephone: (707) 552-4545 Private Legal status:

Owner/Operator Type: Owner Owner/Op start date: Not reported Owner/Op end date: Not reported

NOT REQUIRED Owner/operator name: **NOT REQUIRED** Owner/operator address:

NOT REQUIRED, ME 99999

Not reported

Owner/operator country: Not reported Owner/operator telephone: (415) 555-1212 Legal status: Private Owner/Operator Type: Operator Owner/Op start date: Not reported

Handler Activities Summary:

Owner/Op end date:

U.S. importer of hazardous waste: No Mixed waste (haz. and radioactive): No Recycler of hazardous waste: No Transporter of hazardous waste: No Treater, storer or disposer of HW: No Underground injection activity: No On-site burner exemption: No Furnace exemption: No Used oil fuel burner: No Used oil processor: No

Direction Distance

Elevation Site Database(s) EPA ID Number

# **TOYOTA OF VALLEJO (Continued)**

1000290770

**EDR ID Number** 

User oil refiner: No
Used oil fuel marketer to burner: No
Used oil Specification marketer: No
Used oil transfer facility: No
Used oil transporter: No

Violation Status: No violations found

FINDS:

Registry ID: 110002740785

Environmental Interest/Information System

The NEI (National Emissions Inventory) database contains information on stationary and mobile sources that emit criteria air pollutants and their precursors, as well as hazardous air pollutants (HAPs).

California Hazardous Waste Tracking System - Datamart (HWTS-DATAMART) provides California with information on hazardous waste shipments for generators, transporters, and treatment, storage, and disposal facilities.

RCRAInfo is a national information system that supports the Resource Conservation and Recovery Act (RCRA) program through the tracking of events and activities related to facilities that generate, transport, and treat, store, or dispose of hazardous waste. RCRAInfo allows RCRA program staff to track the notification, permit, compliance, and corrective action activities required under RCRA.

HAZNET:

Year: 2008

Gepaid: CAD981659154

Contact: P E WILEIA/CONTROLLER

Telephone: 7075524545 Mailing Name: Not reported

Mailing Address: 1001 ADMIRAL CALLAGHAN LN Mailing City, St, Zip: VALLEJO, CA 945913681

Gen County: Solano
TSD EPA ID: CAD980887418
TSD County: Alameda

Waste Category: Hydrocarbon solvents (benzene, hexane, Stoddard, Etc.)

Disposal Method: STORAGE, BULKING, AND/OR TRANSFER OFF SITE--NO TREATMENT/REOVERY

(H010-H129) OR (H131-H135)

Tons: 0.0417 Facility County: Solano

Year: 2008

Gepaid: CAD981659154

Contact: P E WILEIA/CONTROLLER

Telephone: 7075524545 Mailing Name: Not reported

Mailing Address: 1001 ADMIRAL CALLAGHAN LN Mailing City,St,Zip: VALLEJO, CA 945913681

Gen County: Solano
TSD EPA ID: CAD059494310
TSD County: Santa Clara

Direction Distance

Elevation Site Database(s) EPA ID Number

# **TOYOTA OF VALLEJO (Continued)**

1000290770

**EDR ID Number** 

Waste Category: Liquids with halogenated organic compounds >= 1,000 Mg./L

Disposal Method: STORAGE, BULKING, AND/OR TRANSFER OFF SITE--NO TREATMENT/REOVERY

(H010-H129) OR (H131-H135)

Tons: 0.2502 Facility County: Solano

Year: 2008

Gepaid: CAD981659154

Contact: P E WILEIA/CONTROLLER

Telephone: 7075524545 Mailing Name: Not reported

Mailing Address: 1001 ADMIRAL CALLAGHAN LN

Mailing City, St, Zip: VALLEJO, CA 945913681

Gen County: Solano
TSD EPA ID: CAD980887418
TSD County: Alameda

Waste Category: Unspecified aqueous solution

Disposal Method: STORAGE, BULKING, AND/OR TRANSFER OFF SITE--NO TREATMENT/REOVERY

(H010-H129) OR (H131-H135)

Tons: 0.504 Facility County: Solano

Year: 2007

Gepaid: CAD981659154

Contact: P E WILEIA/CONTROLLER

Telephone: 7075524545 Mailing Name: Not reported

Mailing Address: 1001 ADMIRAL CALLAGHAN LN Mailing City, St, Zip: VALLEJO, CA 945913681

Gen County: Solano
TSD EPA ID: CAD980887418
TSD County: Alameda

Waste Category: Waste oil and mixed oil

Disposal Method: STORAGE, BULKING, AND/OR TRANSFER OFF SITE--NO TREATMENT/REOVERY

(H010-H129) OR (H131-H135)

Tons: 0.57 Facility County: Solano

Year: 2007

Gepaid: CAD981659154

Contact: P E WILEIA/CONTROLLER

Telephone: 7075524545 Mailing Name: Not reported

Mailing Address: 1001 ADMIRAL CALLAGHAN LN Mailing City,St,Zip: VALLEJO, CA 945913681

Gen County: Solano

TSD EPA ID: NVD980895338

TSD County: 99

Waste Category: Off-specification, aged or surplus organics

Disposal Method: STORAGE, BULKING, AND/OR TRANSFER OFF SITE--NO TREATMENT/REOVERY

(H010-H129) OR (H131-H135)

Tons: 0.04 Facility County: Solano

<u>Click this hyperlink</u> while viewing on your computer to access 25 additional CA\_HAZNET: record(s) in the EDR Site Report.

Direction Distance

Elevation Site Database(s) EPA ID Number

B12 TOYOTA OF VALLEJO LUST S101595054
ESE 1001 ADMIRAL CALLAGHAN LN CA FID UST N/A

1/8-1/4 VALLEJO, CA 94591

0.162 mi.

853 ft. Site 4 of 4 in cluster B

Relative: LUST:

 Higher
 Region:
 STATE

 Global Id:
 T0609500305

 Actual:
 Latitude:
 38.132535

 117 ft.
 Longitude:
 -122.223965

Case Type: LUST Cleanup Site
Status: Completed - Case Closed

Status Date: 07/22/1998

Lead Agency: SOLANO COUNTY LOP

Case Worker: MCK

Local Agency: SOLANO COUNTY LOP

RB Case Number: 48-0335
LOC Case Number: 10638
File Location: Not reported
Potential Media Affect: Under Investigation

Potential Contaminants of Concern: Gasoline Site History: Not reported

Click here to access the California GeoTracker records for this facility:

LUST:

Global Id: T0609500305

Contact Type: Local Agency Caseworker
Contact Name: MISTY C. KALTREIDER
Organization Name: SOLANO COUNTY LOP

Address: 675 TEXAS STREET, SUITE 5500

City: FAIRFIELD

Email: mkaltreider@solanocounty.com

Phone Number: 7077843311

Global Id: T0609500305

Contact Type: Regional Board Caseworker Contact Name: MARY ROSE CASSA

Organization Name: SAN FRANCISCO BAY RWQCB (REGION 2)

Address: 1515 CLAY STREET

City: OAKLAND

Email: mcassa@waterboards.ca.gov

Phone Number: 5106222447

LUST:

Global Id: T0609500305 Action Type: Other

 Date:
 1950-01-01 00:00:00

 Action:
 Leak Discovery

Global Id: T0609500305

Action Type: Other

 Date:
 1950-01-01 00:00:00

 Action:
 Leak Stopped

Global Id: T0609500305 Action Type: Other

Date: 1950-01-01 00:00:00

**EDR ID Number** 

**SWEEPS UST** 

**HAZNET** 

Direction Distance

Elevation Site Database(s) **EPA ID Number** 

# **TOYOTA OF VALLEJO (Continued)**

S101595054

**EDR ID Number** 

Action: Leak Reported

LUST REG 2:

Region: 48-0335 Facility Id: Facility Status: Case Closed Case Number: 48-10638 How Discovered: Tank Closure Leak Cause: UNK Leak Source: UNK

Date Leak Confirmed: Not reported

Oversight Program: LUST

Prelim. Site Assesment Wokplan Submitted: Not reported Preliminary Site Assesment Began: Not reported Pollution Characterization Began: 7/21/1998 Pollution Remediation Plan Submitted: Not reported Date Remediation Action Underway: Not reported Date Post Remedial Action Monitoring Began: Not reported

CA FID UST:

Facility ID: 48000952 Regulated By: **UTNKA** Regulated ID: Not reported Cortese Code: Not reported SIC Code: Not reported Facility Phone: Not reported Not reported Mail To:

1000 VAN NESS AVE Mailing Address:

Mailing Address 2: Not reported Mailing City, St, Zip: VALLEJO 94590 Contact: Not reported Contact Phone: Not reported Not reported DUNs Number: NPDES Number: Not reported EPA ID: Not reported Comments: Not reported Status: Active

SWEEPS UST:

Status: Α Comp Number: 12114 Number:

Board Of Equalization: 44-027650 03-07-89 Ref Date: Act Date: 03-07-89 03-07-89 Created Date: Tank Status: Α

Owner Tank Id: Not reported

Swrcb Tank Id: 48-087-012114-000001

Actv Date: 03-07-89 Capacity: 4000 Tank Use: M.V. FUEL

Stg:

Content: **REG UNLEADED** 

Number Of Tanks: 5

Direction Distance Elevation

evation Site Database(s) EPA ID Number

# **TOYOTA OF VALLEJO (Continued)**

S101595054

**EDR ID Number** 

 Status:
 A

 Comp Number:
 12114

 Number:
 9

 Board Of Equalization:
 44-027650

 Ref Date:
 03-07-89

 Act Date:
 03-07-89

Created Date: 03-07-89 Tank Status: A

Owner Tank Id: Not reported

Swrcb Tank Id: 48-087-012114-000002

 Actv Date:
 03-07-89

 Capacity:
 3000

 Tank Use:
 M.V. FUEL

 Stg:
 P

 Content:
 DIESEL

Number Of Tanks: Not reported

Status: A

Comp Number:

 Number:
 9

 Board Of Equalization:
 44-027650

 Ref Date:
 03-07-89

 Act Date:
 03-07-89

 Created Date:
 03-07-89

 Tank Status:
 A

Owner Tank Id: Not reported

Swrcb Tank Id: 48-087-012114-000003

12114

 Actv Date:
 03-07-89

 Capacity:
 550

 Tank Use:
 OIL

 Stg:
 W

Content: WASTE OIL Number Of Tanks: Not reported

 Status:
 A

 Comp Number:
 12114

 Number:
 9

 Board Of Equalization:
 44-027650

 Ref Date:
 03-07-89

 Act Date:
 03-07-89

 Created Date:
 03-07-89

Tank Status: A

Owner Tank Id: Not reported

Swrcb Tank Id: 48-087-012114-000004

 Actv Date:
 03-07-89

 Capacity:
 550

 Tank Use:
 OIL

 Stg:
 P

 Content:
 NEW OIL

Content: NEW OIL
Number Of Tanks: Not reported

 Status:
 A

 Comp Number:
 12114

 Number:
 9

 Board Of Equalization:
 44-027650

 Ref Date:
 03-07-89

 Act Date:
 03-07-89

Direction Distance

**EDR ID Number** Elevation Site Database(s) **EPA ID Number** 

# **TOYOTA OF VALLEJO (Continued)**

S101595054

Created Date: 03-07-89

Tank Status: Α

Owner Tank Id: Not reported

48-087-012114-00005 Swrcb Tank Id:

Actv Date: 03-07-89 Capacity: 550 CHEMICAL Tank Use:

Stg: W

WASTE COOLAN Content: Number Of Tanks: Not reported

HAZNET:

2010 Year:

Gepaid: CAD981659154 Contact: **REBECA A PALACIOS** 

Telephone: 7075524545 Mailing Name: Not reported

Mailing Address: 1001 ADMIRAL CALLAGHAN LN

Mailing City, St, Zip: VALLEJO, CA 945913681

Gen County: Not reported TSD EPA ID: CAD980887418 TSD County: Not reported

Waste Category: Hydrocarbon solvents (benzene, hexane, Stoddard, Etc.)

STORAGE, BULKING, AND/OR TRANSFER OFF SITE--NO TREATMENT/REOVERY Disposal Method:

(H010-H129) OR (H131-H135)

Tons: 0.0417 Facility County: Solano

Year: 2010

Gepaid: CAD981659154 Contact: **REBECA A PALACIOS** 

Telephone: 7075524545 Mailing Name: Not reported

Mailing Address: 1001 ADMIRAL CALLAGHAN LN Mailing City,St,Zip: VALLEJO, CA 945913681

Gen County: Not reported TSD EPA ID: CAD980887418 TSD County: Not reported

Off-specification, aged or surplus inorganics Waste Category:

STORAGE, BULKING, AND/OR TRANSFER OFF SITE--NO TREATMENT/REOVERY Disposal Method:

(H010-H129) OR (H131-H135)

Tons: 0.0375 Facility County: Solano

2010 Year:

CAD981659154 Gepaid: Contact: **REBECA A PALACIOS** 

Telephone: 7075524545 Mailing Name: Not reported

1001 ADMIRAL CALLAGHAN LN Mailing Address: Mailing City, St, Zip: VALLEJO, CA 945913681

Gen County: Not reported TSD EPA ID: CAD980887418 TSD County: Not reported

Waste Category: Unspecified aqueous solution

Disposal Method: STORAGE, BULKING, AND/OR TRANSFER OFF SITE--NO TREATMENT/REOVERY

(H010-H129) OR (H131-H135)

Direction Distance

**EDR ID Number** Elevation Site Database(s) **EPA ID Number** 

# **TOYOTA OF VALLEJO (Continued)**

S101595054

Tons: 0.126 Facility County: Solano

2010 Year:

Gepaid: CAD981659154 Contact: **REBECA A PALACIOS** 

Telephone: 7075524545 Mailing Name: Not reported

Mailing Address: 1001 ADMIRAL CALLAGHAN LN Mailing City, St, Zip: VALLEJO, CA 945913681

Gen County: Not reported TSD EPA ID: CAD980887418 TSD County: Not reported

Waste Category: Hydrocarbon solvents (benzene, hexane, Stoddard, Etc.)

STORAGE, BULKING, AND/OR TRANSFER OFF SITE--NO TREATMENT/REOVERY Disposal Method:

(H010-H129) OR (H131-H135)

0.0834 Tons: Facility County: Solano

2010 Year:

Gepaid: CAD981659154 Contact: **REBECA A PALACIOS** 

Telephone: 7075524545 Mailing Name: Not reported

1001 ADMIRAL CALLAGHAN LN Mailing Address: Mailing City, St, Zip: VALLEJO, CA 945913681

Gen County: Not reported TSD EPA ID: CAD980887418 TSD County: Not reported

Waste Category: Unspecified aqueous solution

Disposal Method: STORAGE, BULKING, AND/OR TRANSFER OFF SITE--NO TREATMENT/REOVERY

(H010-H129) OR (H131-H135)

Tons: 0.126 Facility County: Solano

> Click this hyperlink while viewing on your computer to access 5 additional CA\_HAZNET: record(s) in the EDR Site Report.

C13 STOP AND SAVE UST U003641240 South **501 FAIRGROUNDS DR** N/A

1/8-1/4 **VALLEJO, CA 94589** 0.178 mi.

938 ft. Site 1 of 3 in cluster C

UST: Relative:

Facility ID: 3698 Higher

Latitude: 38.12853 Actual: Longitude: -122.22938 117 ft.

SOLANO CO. UST:

10837 Facility Id: Facility Status: Active Facility Phone: 707-554-2330

Program: 23U

Inventory Number:

Inventory Type: Gas Station - Retail (111)

Direction Distance

Distance Elevation Site EDR ID Number

EDR ID Number

EPA ID Number

STOP AND SAVE (Continued) U003641240

Inventory Description: Not reported

Permit Expire/Last service: LETTER/REPORT WRITING 10/31/11, 10/31/11

Last Service Date: 06/06/11

Inventory Number: 2

Inventory Type: Gas Station - Retail (111)

Inventory Description: Not reported

Permit Expire/Last service: ROUTINE - INITIAL (INVENTORIED) 10/31/11, 10/31/11

Last Service Date: 06/01/11

Inventory Number: 3

Inventory Type: Gas Station - Retail (111)

Inventory Description: Not reported

Permit Expire/Last service: ROUTINE - INITIAL (INVENTORIED) 10/31/11, 10/31/11

Last Service Date: 06/01/11

C14 FOOD AND LIQUOR 10 HIST UST U001598803
South 501 FAIRGROUNDS DR N/A

1/8-1/4 0.182 mi.

Actual:

116 ft.

962 ft. Site 2 of 3 in cluster C

**VALLEJO, CA 94590** 

Polative: HIST UST:

Relative: HIST UST: Region:

Facility ID: 00000068986
Facility Type: Gas Station
Other Type: Not reported

Total Tanks: 0003

Contact Name: Not reported 7077456691

Owner Name: CUSTOMER COMPANY
Owner Address: 1765 PARK ROAD
Owner City,St,Zip: BENICIA, CA 94510

STATE

Tank Num: 001
Container Num: 10-R
Year Installed: 1984
Tank Capacity: 00012000
Tank Used for: WASTE
Type of Fuel: 2

Tank Construction: Unkown inches

Leak Detection: Stock Inventor, Sensor Instrument, Pressure Test, 10

Tank Num: 002
Container Num: 10-U
Year Installed: 1984
Tank Capacity: 00012000
Tank Used for: PRODUCT
Type of Fuel: UNLEADED
Tank Construction: Not reported

Leak Detection: Stock Inventor, Sensor Instrument, Pressure Test, 10

Tank Num: 003
Container Num: 10-P
Year Installed: 1984
Tank Capacity: 00012000

Direction Distance

**EDR ID Number** Elevation Site Database(s) **EPA ID Number** 

**FOOD AND LIQUOR 10 (Continued)** U001598803

Tank Used for: **PRODUCT** UNLEADED Type of Fuel: Tank Construction: Not reported

Leak Detection: Stock Inventor, Sensor Instrument, Pressure Test, 10

C15 **DJ'S LIQUOR AND FOOD** S101595060 CA FID UST South **501 FAIRGROUNDS DR SWEEPS UST** N/A VALLEJO, CA 94590

1/8-1/4 0.182 mi.

962 ft. Site 3 of 3 in cluster C

Relative:

CA FID UST:

Higher Facility ID: 48001042 Regulated By: **UTNKA** Actual: Regulated ID: Not reported 116 ft. Cortese Code: Not reported

SIC Code: Not reported Facility Phone: Not reported Mail To: Not reported

501 FAIRGROUNDS DR Mailing Address:

Mailing Address 2: Not reported Mailing City, St, Zip: VALLEJO 94590 Contact: Not reported Not reported Contact Phone: **DUNs Number:** Not reported NPDES Number: Not reported EPA ID: Not reported Comments: Not reported Active Status:

SWEEPS UST:

Status: Α Comp Number: 12145 Number: 9

Board Of Equalization: 44-027661 Ref Date: 07-10-89 07-10-89 Act Date: Created Date: 07-10-89 Tank Status: Α

Owner Tank Id:

Not reported Swrcb Tank Id: 48-087-012145-000001

Actv Date: 07-10-89 Capacity: 12000 Tank Use: M.V. FUEL Stg: Content: **LEADED** 

Number Of Tanks: 3

Status: Α Comp Number: 12145 Number:

Board Of Equalization: 44-027661 Ref Date: 07-10-89 Act Date: 07-10-89 Created Date: 07-10-89 Tank Status: Α

Not reported Owner Tank Id:

Direction Distance

**EDR ID Number** Elevation Site Database(s) **EPA ID Number** 

DJ'S LIQUOR AND FOOD (Continued)

Swrcb Tank Id: 48-087-012145-000002

Actv Date: 07-10-89 12000 Capacity: Tank Use: M.V. FUEL

Stg:

**REG UNLEADED** Content: Number Of Tanks: Not reported

Status: Comp Number: 12145 Number:

Board Of Equalization: 44-027661 07-10-89 Ref Date: Act Date: 07-10-89 07-10-89 Created Date: Tank Status:

Owner Tank Id: Not reported

48-087-012145-000003 Swrcb Tank Id:

Actv Date: 07-10-89 12000 Capacity: M.V. FUEL Tank Use:

Stg:

**REG UNLEADED** Content: Number Of Tanks: Not reported

D16 **AVERY GREENE MOTORS** South 800 ADMIRAL CALLAGHAN LN

1/4-1/2 VALLEJO, CA 94590 0.326 mi.

1719 ft. Site 1 of 2 in cluster D

Relative:

NPDES: Higher

Npdes Number: CAS000002 Actual: Facility Status: Terminated 103 ft. Agency Id: Not reported

Region:

Regulatory Measure Id: 307583 Order No:

2009-0009-DWQ Regulatory Measure Type: Enrollee Place Id: Not reported WDID: 2 48C342997 Program Type: Construction Adoption Date Of Regulatory Measure: Not reported

Effective Date Of Regulatory Measure: 08/11/2006 Expiration Date Of Regulatory Measure: Not reported Termination Date Of Regulatory Measure: 08/17/2010

Discharge Name: AVERY GREENE HONDA Discharge Address: 800 ADMIRAL CALLAGHAN LANE

Discharge City: **VALLEJO** Discharge State: CA Discharge Zip: Not reported

LUST:

Region: STATE T0609500217 Global Id: Latitude: 38.126437

S101595060

**NPDES** 

**HAZNET EMI** 

**SWEEPS UST** 

**LUST** 

**UST** 

U003641170

N/A

Direction Distance

**EDR ID Number** Elevation Site Database(s) **EPA ID Number** 

#### **AVERY GREENE MOTORS (Continued)**

U003641170

-122.226264 Longitude: LUST Cleanup Site Case Type: Status: Completed - Case Closed

Status Date: 02/21/1995

Lead Agency: SOLANO COUNTY LOP

Case Worker: MCK

Local Agency: SOLANO COUNTY LOP

RB Case Number: 48-0232 LOC Case Number: 10148 File Location: Not reported Potential Media Affect: **Under Investigation** 

Potential Contaminants of Concern: Diesel Site History: Not reported

Click here to access the California GeoTracker records for this facility:

LUST:

Global Id: T0609500217

Contact Type: Local Agency Caseworker MISTY C. KALTREIDER Contact Name: SOLANO COUNTY LOP Organization Name:

Address: 675 TEXAS STREET, SUITE 5500

City: **FAIRFIELD** 

Email: mkaltreider@solanocounty.com

Phone Number: 7077843311

Global Id: T0609500217

Contact Type: Regional Board Caseworker Contact Name: MARY ROSE CASSA

SAN FRANCISCO BAY RWQCB (REGION 2) Organization Name:

Address: 1515 CLAY STREET

City: OAKLAND

Email: mcassa@waterboards.ca.gov

5106222447 Phone Number:

LUST:

Global Id: T0609500217 Action Type: Other

1950-01-01 00:00:00 Date: Action: Leak Discovery

Global Id: T0609500217

Action Type: Other

1950-01-01 00:00:00 Date: Action: Leak Stopped

Global Id: T0609500217

Action Type: Other

1950-01-01 00:00:00 Date: Action: Leak Reported

LUST REG 2:

Region:

48-0232 Facility Id: Facility Status: Case Closed Case Number: 10148

Direction Distance

Elevation Site Database(s) EPA ID Number

# **AVERY GREENE MOTORS (Continued)**

U003641170

**EDR ID Number** 

How Discovered: Tank Closure
Leak Cause: UNK
Leak Source: UNK
Date Leak Confirmed: 9/8/1993
Oversight Program: LUST

Prelim. Site Assesment Wokplan Submitted:
Preliminary Site Assesment Began:
Pollution Characterization Began:
Pollution Remediation Plan Submitted:
Not reported
Not reported
Not reported
Not reported
Post Remediation Action Underway:
Not reported
Not reported
Not reported

SOLANO CO. LUST:

Region: SOLANO
Facility ID: 10148
Facility Status: Inactive
Facility Phone: 707-551-3200

Program: 29S Inventory Number: 1

Inventory Type: LOP - Closed Site (128)

Inventory Description: Not reported Last service/permit exp: Not reported Last service date: Not reported

SOLANO CO. UST:

Facility Id: 10148
Facility Status: Inactive
Facility Phone: 707-551-3200

Program: 23U

Inventory Number:

Inventory Type: Underground Storage Tank (1)

Inventory Description: Not reported Permit Expire/Last service: Not reported Last Service Date: Not reported

Inventory Number: 2

Inventory Type: Underground Storage Tank (1)

Inventory Description: Not reported Permit Expire/Last service: Not reported Last Service Date: Not reported

Inventory Number: 3

Inventory Type: Underground Storage Tank (1)

Inventory Description: Not reported Permit Expire/Last service: Not reported Last Service Date: Not reported

SWEEPS UST:

Status: A
Comp Number: 10735
Number: 9

Board Of Equalization: 44-027645 Ref Date: 10-03-89

Direction
Distance

Elevation Site Database(s) EPA ID Number

# **AVERY GREENE MOTORS (Continued)**

U003641170

**EDR ID Number** 

Act Date: 10-03-89
Created Date: 02-29-88
Tank Status: A
Owner Tank Id: 3

Swrcb Tank Id: 48-087-010735-000001

 Actv Date:
 03-07-89

 Capacity:
 1000

 Tank Use:
 M.V. FUEL

 Stg:
 P

 Content:
 DIESEL

 Number Of Tanks:
 3

Status: A
Comp Number: 10735
Number: 9

 Board Of Equalization:
 44-027645

 Ref Date:
 10-03-89

 Act Date:
 10-03-89

 Created Date:
 02-29-88

 Tank Status:
 A

Owner Tank Id:

Swrcb Tank Id: 48-087-010735-000002

 Actv Date:
 03-07-89

 Capacity:
 1000

 Tank Use:
 M.V. FUEL

 Stg:
 P

Content: REG UNLEADED Number Of Tanks: Not reported

Status: A
Comp Number: 10735
Number: 9

 Board Of Equalization:
 44-027645

 Ref Date:
 10-03-89

 Act Date:
 10-03-89

 Created Date:
 02-29-88

 Tank Status:
 A

 Owner Tank Id:
 2

Swrcb Tank Id: 48-087-010735-000003

 Actv Date:
 03-07-89

 Capacity:
 550

 Tank Use:
 OIL

 Stg:
 W

Content: WASTE OIL Number Of Tanks: Not reported

HAZNET:

Year: 2010

Gepaid: CAD981632136

Contact: JIM FOX SERVICE MANAGER

Telephone: 7075513200
Mailing Name: Not reported
Mailing Address: PO BOX 6600

Mailing City, St, Zip: VALLEJO, CA 945910657

Gen County: Not reported TSD EPA ID: CAT080013352 TSD County: Not reported

Direction Distance

Elevation Site Database(s) EPA ID Number

# **AVERY GREENE MOTORS (Continued)**

U003641170

**EDR ID Number** 

Waste Category: Unspecified oil-containing waste

Disposal Method: OTHER RECOVERY OF RECLAMATION FOR REUSE INCLUDING ACID REGENERATION,

ORGANICS RECOVERY ECT

Tons: 3.753 Facility County: Solano

Year: 2010

Gepaid: CAD981632136

Contact: JIM FOX SERVICE MANAGER

Telephone: 7075513200
Mailing Name: Not reported
Mailing Address: PO BOX 6600

Mailing City, St, Zip: VALLEJO, CA 945910657

Gen County: Not reported
TSD EPA ID: CAT080013352
TSD County: Not reported

Waste Category: Off-specification, aged or surplus organics

Disposal Method: OTHER RECOVERY OF RECLAMATION FOR REUSE INCLUDING ACID REGENERATION,

ORGANICS RECOVERY ECT

Tons: 0.0429 Facility County: Solano

Year: 2010

Gepaid: CAD981632136

Contact: JIM FOX SERVICE MANAGER

Telephone: 7075513200
Mailing Name: Not reported
Mailing Address: PO BOX 6600

Mailing City, St, Zip: VALLEJO, CA 945910657

Gen County: Not reported
TSD EPA ID: CAT080013352
TSD County: Not reported

Waste Category: Unspecified oil-containing waste

Disposal Method: OTHER RECOVERY OF RECLAMATION FOR REUSE INCLUDING ACID REGENERATION,

ORGANICS RECOVERY ECT

Tons: 0.2085 Facility County: Solano

Year: 2010

Gepaid: CAD981632136

Contact: JIM FOX SERVICE MANAGER

Telephone: 7075513200
Mailing Name: Not reported
Mailing Address: PO BOX 6600

Mailing City, St, Zip: VALLEJO, CA 945910657

Gen County: Not reported
TSD EPA ID: CAD008252405
TSD County: Not reported

Waste Category: Aqueous solution with total organic residues 10 percent or more

Disposal Method: FUEL BLENDING PRIOR TO ENERGY RECOVERY AT ANOTHER SITE

Tons: 0.1251 Facility County: Solano

Year: 2010

Gepaid: CAD981632136

Contact: JIM FOX SERVICE MANAGER

Telephone: 7075513200

Direction Distance

**EDR ID Number** Elevation Site Database(s) **EPA ID Number** 

#### **AVERY GREENE MOTORS (Continued)**

U003641170

Mailing Name: Not reported PO BOX 6600 Mailing Address:

Mailing City,St,Zip: VALLEJO, CA 945910657

Gen County: Not reported CAT080013352 TSD EPA ID: TSD County: Not reported

Waste Category: Unspecified oil-containing waste

OTHER RECOVERY OF RECLAMATION FOR REUSE INCLUDING ACID REGENERATION, Disposal Method:

ORGANICS RECOVERY ECT

Tons: 0.0834 Facility County: Solano

> Click this hyperlink while viewing on your computer to access 17 additional CA\_HAZNET: record(s) in the EDR Site Report.

EMI:

1996 Year: County Code: 48 Air Basin: SF Facility ID: 10405 Air District Name: BA SIC Code: 7532

BAY AREA AQMD Air District Name: Community Health Air Pollution Info System: Not reported Consolidated Emission Reporting Rule: Not reported

Total Organic Hydrocarbon Gases Tons/Yr: Reactive Organic Gases Tons/Yr: 1 Carbon Monoxide Emissions Tons/Yr: 0 NOX - Oxides of Nitrogen Tons/Yr: 0 0 SOX - Oxides of Sulphur Tons/Yr: Particulate Matter Tons/Yr: O Part. Matter 10 Micrometers & Smllr Tons/Yr:

1997 Year: County Code: 48 Air Basin: SF Facility ID: 10405 Air District Name: BA SIC Code: 7532

Air District Name: BAY AREA AQMD Community Health Air Pollution Info System: Not reported Consolidated Emission Reporting Rule: Not reported

Total Organic Hydrocarbon Gases Tons/Yr: Reactive Organic Gases Tons/Yr: 1 Carbon Monoxide Emissions Tons/Yr: 0 NOX - Oxides of Nitrogen Tons/Yr: 0 SOX - Oxides of Sulphur Tons/Yr: 0 Particulate Matter Tons/Yr: 0 Part. Matter 10 Micrometers & Smllr Tons/Yr:

Year: 1998 County Code: 48 SF Air Basin: Facility ID: 10405 Air District Name: BA SIC Code: 7532

**BAY AREA AQMD** Air District Name:

Direction Distance Elevation

n Site Database(s) EPA ID Number

#### **AVERY GREENE MOTORS (Continued)**

U003641170

**EDR ID Number** 

Community Health Air Pollution Info System: Not reported Consolidated Emission Reporting Rule: Not reported

Total Organic Hydrocarbon Gases Tons/Yr: 1
Reactive Organic Gases Tons/Yr: 1
Carbon Monoxide Emissions Tons/Yr: 0
NOX - Oxides of Nitrogen Tons/Yr: 0
SOX - Oxides of Sulphur Tons/Yr: 0
Particulate Matter Tons/Yr: 0
Part. Matter 10 Micrometers & Smllr Tons/Yr: 0

 Year:
 1999

 County Code:
 48

 Air Basin:
 SF

 Facility ID:
 10405

 Air District Name:
 BA

 SIC Code:
 7532

Air District Name: BAY AREA AQMD
Community Health Air Pollution Info System: Not reported
Consolidated Emission Reporting Rule: Not reported

Total Organic Hydrocarbon Gases Tons/Yr: 2
Reactive Organic Gases Tons/Yr: 1
Carbon Monoxide Emissions Tons/Yr: 0
NOX - Oxides of Nitrogen Tons/Yr: 0
SOX - Oxides of Sulphur Tons/Yr: 0
Particulate Matter Tons/Yr: 0
Part. Matter 10 Micrometers & Smllr Tons/Yr: 0

 Year:
 2000

 County Code:
 48

 Air Basin:
 SF

 Facility ID:
 10405

 Air District Name:
 BA

 SIC Code:
 7532

Air District Name:

Community Health Air Pollution Info System:

Consolidated Emission Reporting Rule:

BAY AREA AQMD

Not reported

Not reported

Total Organic Hydrocarbon Gases Tons/Yr: 2
Reactive Organic Gases Tons/Yr: 1
Carbon Monoxide Emissions Tons/Yr: 0
NOX - Oxides of Nitrogen Tons/Yr: 0
SOX - Oxides of Sulphur Tons/Yr: 0
Particulate Matter Tons/Yr: 0
Part. Matter 10 Micrometers & Smllr Tons/Yr: 0

 Year:
 2001

 County Code:
 48

 Air Basin:
 SF

 Facility ID:
 10405

 Air District Name:
 BA

 SIC Code:
 7532

Air District Name: BAY AREA AQMD
Community Health Air Pollution Info System: Not reported
Consolidated Emission Reporting Rule: Not reported

Total Organic Hydrocarbon Gases Tons/Yr: 1
Reactive Organic Gases Tons/Yr: 1
Carbon Monoxide Emissions Tons/Yr: 0
NOX - Oxides of Nitrogen Tons/Yr: 0

Direction Distance Elevation

on Site Database(s) EPA ID Number

# **AVERY GREENE MOTORS (Continued)**

U003641170

**EDR ID Number** 

SOX - Oxides of Sulphur Tons/Yr: 0
Particulate Matter Tons/Yr: 0
Part. Matter 10 Micrometers & Smllr Tons/Yr: 0

 Year:
 2002

 County Code:
 48

 Air Basin:
 SF

 Facility ID:
 10405

 Air District Name:
 BA

 SIC Code:
 7532

Air District Name:

Community Health Air Pollution Info System:

Consolidated Emission Reporting Rule:

BAY AREA AQMD

Not reported

Not reported

Total Organic Hydrocarbon Gases Tons/Yr: 2
Reactive Organic Gases Tons/Yr: 1
Carbon Monoxide Emissions Tons/Yr: 0
NOX - Oxides of Nitrogen Tons/Yr: 0
SOX - Oxides of Sulphur Tons/Yr: 0
Particulate Matter Tons/Yr: 0
Part. Matter 10 Micrometers & Smllr Tons/Yr: 0

 Year:
 2003

 County Code:
 48

 Air Basin:
 SF

 Facility ID:
 10405

 Air District Name:
 BA

 SIC Code:
 7532

Air District Name: BAY AREA AQMD
Community Health Air Pollution Info System: Not reported
Consolidated Emission Reporting Rule: Not reported

Total Organic Hydrocarbon Gases Tons/Yr: 2
Reactive Organic Gases Tons/Yr: 1
Carbon Monoxide Emissions Tons/Yr: 0
NOX - Oxides of Nitrogen Tons/Yr: 0
SOX - Oxides of Sulphur Tons/Yr: 0
Particulate Matter Tons/Yr: 0
Part. Matter 10 Micrometers & Smllr Tons/Yr: 0

 Year:
 2004

 County Code:
 48

 Air Basin:
 SF

 Facility ID:
 10405

 Air District Name:
 BA

 SIC Code:
 7532

Air District Name:

Community Health Air Pollution Info System:

Consolidated Emission Reporting Rule:

Total Organic Hydrocarbon Gases Tons/Yr:

Reactive Organic Gases Tons/Yr:

BAY AREA AQMD

Not reported

1.633

1.0356836

Carbon Monoxide Emissions Tons/Yr: 0
NOX - Oxides of Nitrogen Tons/Yr: 0
SOX - Oxides of Sulphur Tons/Yr: 0
Particulate Matter Tons/Yr: 0
Part. Matter 10 Micrometers & Smllr Tons/Yr: 0

Year: 2005 County Code: 48

Direction Distance

**EDR ID Number** Elevation Site Database(s) **EPA ID Number** 

#### **AVERY GREENE MOTORS (Continued)**

U003641170

Air Basin: SF Facility ID: 10405 Air District Name: BA SIC Code: 7532

Air District Name: **BAY AREA AQMD** Community Health Air Pollution Info System: Not reported Consolidated Emission Reporting Rule: Not reported Total Organic Hydrocarbon Gases Tons/Yr: 1.634 Reactive Organic Gases Tons/Yr: 1.0365141 Carbon Monoxide Emissions Tons/Yr: .004 NOX - Oxides of Nitrogen Tons/Yr: .016 SOX - Oxides of Sulphur Tons/Yr: 0 Particulate Matter Tons/Yr: 0 Part. Matter 10 Micrometers & Smllr Tons/Yr:

Year: 2006 County Code: 48 Air Basin: SF Facility ID: 10405 Air District Name: BA SIC Code: 7532

Air District Name: **BAY AREA AQMD** Community Health Air Pollution Info System: Not reported Consolidated Emission Reporting Rule: Not reported Total Organic Hydrocarbon Gases Tons/Yr: .838 Reactive Organic Gases Tons/Yr: .5091583 Carbon Monoxide Emissions Tons/Yr: .004 NOX - Oxides of Nitrogen Tons/Yr: .016 SOX - Oxides of Sulphur Tons/Yr: 0 Particulate Matter Tons/Yr: 0 Part. Matter 10 Micrometers & Smllr Tons/Yr: 0

2007 Year: County Code: 48 SF Air Basin: 10405 Facility ID: Air District Name: BA SIC Code: 7532

**BAY AREA AQMD** Air District Name: Community Health Air Pollution Info System: Not reported Consolidated Emission Reporting Rule: Not reported Total Organic Hydrocarbon Gases Tons/Yr: .609 Reactive Organic Gases Tons/Yr: .4706932 Carbon Monoxide Emissions Tons/Yr: 0 0 0

NOX - Oxides of Nitrogen Tons/Yr: SOX - Oxides of Sulphur Tons/Yr: Particulate Matter Tons/Yr: 0 Part. Matter 10 Micrometers & Smllr Tons/Yr: 0

2007 Year: County Code: 48 Air Basin: SF Facility ID: 10405 Air District Name: BA SIC Code: 7532

**BAY AREA AQMD** Air District Name: Community Health Air Pollution Info System: Not reported

Direction Distance

**EDR ID Number** Elevation Site Database(s) **EPA ID Number** 

**AVERY GREENE MOTORS (Continued)** 

U003641170

1000372294

CAD981632136

RCRA-SQG

**CA FID UST** 

**HIST UST HAZNET** 

**HIST CORTESE** 

**FINDS** 

Consolidated Emission Reporting Rule: Not reported Total Organic Hydrocarbon Gases Tons/Yr: 1.008 Reactive Organic Gases Tons/Yr: .5811316 Carbon Monoxide Emissions Tons/Yr: .003 NOX - Oxides of Nitrogen Tons/Yr: .012 SOX - Oxides of Sulphur Tons/Yr: Particulate Matter Tons/Yr: n Part. Matter 10 Micrometers & Smllr Tons/Yr: 0

D17 **AVERY GREEN MOTORS 800 ADMIRAL CALLAGHAN LANE** South

1/4-1/2 **VALLEJO, CA 94590** 0.326 mi.

1719 ft. Site 2 of 2 in cluster D

Relative:

RCRA-SQG: Higher

Date form received by agency: 09/01/1996

Actual: Facility name: **AVERY GREEN MOTORS** 103 ft.

Facility address: 800 ADMIRAL CALLAHAM LN

VALLEJO, CA 94590

EPA ID: CAD981632136 Contact: Not reported Contact address: Not reported Not reported

Contact country: Not reported Contact telephone: Not reported Contact email: Not reported

EPA Region: 09

Classification: Small Small Quantity Generator

Description: Handler: generates more than 100 and less than 1000 kg of hazardous

waste during any calendar month and accumulates less than 6000 kg of hazardous waste at any time; or generates 100 kg or less of hazardous waste during any calendar month, and accumulates more than 1000 kg of

hazardous waste at any time

Owner/Operator Summary:

Owner/operator name: **AVERY GREEN** Owner/operator address: NOT REQUIRED

NOT REQUIRED, ME 99999

Owner/operator country: Not reported Owner/operator telephone: (415) 555-1212 Legal status: Private Owner/Operator Type: Owner

Owner/Op start date: Not reported Owner/Op end date: Not reported

NOT REQUIRED Owner/operator name: **NOT REQUIRED** Owner/operator address:

NOT REQUIRED, ME 99999

Owner/operator country: Not reported Owner/operator telephone: (415) 555-1212 Legal status: Private Owner/Operator Type: Operator Owner/Op start date: Not reported Owner/Op end date: Not reported

Direction
Distance

Elevation Site Database(s) EPA ID Number

# **AVERY GREEN MOTORS (Continued)**

1000372294

**EDR ID Number** 

Handler Activities Summary:

U.S. importer of hazardous waste: No Mixed waste (haz. and radioactive): No Recycler of hazardous waste: No Transporter of hazardous waste: No Treater, storer or disposer of HW: No Underground injection activity: No On-site burner exemption: No Furnace exemption: No Used oil fuel burner: No Used oil processor: No User oil refiner: Nο Used oil fuel marketer to burner: No Used oil Specification marketer: No Used oil transfer facility: No Used oil transporter: No

#### **Historical Generators:**

Date form received by agency: 09/01/1996

Facility name: AVERY GREEN MOTORS
Classification: Small Quantity Generator

Date form received by agency: 12/09/1986

Facility name: AVERY GREEN MOTORS
Classification: Large Quantity Generator

Violation Status: No violations found

FINDS:

Registry ID: 110002731063

#### Environmental Interest/Information System

The NEI (National Emissions Inventory) database contains information on stationary and mobile sources that emit criteria air pollutants and their precursors, as well as hazardous air pollutants (HAPs).

California Hazardous Waste Tracking System - Datamart (HWTS-DATAMART) provides California with information on hazardous waste shipments for generators, transporters, and treatment, storage, and disposal facilities.

RCRAInfo is a national information system that supports the Resource Conservation and Recovery Act (RCRA) program through the tracking of events and activities related to facilities that generate, transport, and treat, store, or dispose of hazardous waste. RCRAInfo allows RCRA program staff to track the notification, permit, compliance, and corrective action activities required under RCRA.

#### CORTESE:

Region: CORTESE
Facility County Code: 48
Reg By: LTNKA
Reg Id: 48-0232

Direction
Distance

Elevation Site Database(s) EPA ID Number

# **AVERY GREEN MOTORS (Continued)**

1000372294

**EDR ID Number** 

CA FID UST:

48002408 Facility ID: UTNKA Regulated By: Regulated ID: 00010735 Cortese Code: Not reported SIC Code: Not reported Facility Phone: Not reported Mail To: Not reported Mailing Address: P O BOX Mailing Address 2: Not reported Mailing City, St, Zip: VALLEJO 94590 Contact: Not reported Contact Phone: Not reported DUNs Number: Not reported NPDES Number: Not reported Not reported EPA ID: Not reported Comments: Status: Active

HIST UST:

Region: STATE
Facility ID: 00000010735
Facility Type: Other

Facility Type: Other

Other Type: AUTO DEALER

Total Tanks: 0003

Contact Name: AVERY GREENE 7075531100

Owner Name: AVERY GREENE MOTORS AVERY GREE

Owner Address: 800 ADMIRAL CALLAGHAN LANE

Owner City,St,Zip: VALLEJO, CA 94590

Tank Num: 001
Container Num: 003
Year Installed: 83
Tank Capacity: 00001000
Tank Used for: PRODUCT
Type of Fuel: DIESEL
Tank Construction: Not reported

Leak Detection: Visual, Stock Inventor

Tank Num: 002 Container Num: 001 Year Installed: 83

Tank Capacity: 00001000
Tank Used for: PRODUCT
Type of Fuel: UNLEADED
Tank Construction: Not reported

Leak Detection: Visual, Stock Inventor

Tank Num: 003
Container Num: 002
Year Installed: 1978
Tank Capacity: 00000200
Tank Used for: PRODUCT
Type of Fuel: WASTE OIL
Tank Construction: Not reported

Map ID MAP FINDINGS

Direction Distance

**EDR ID Number** Elevation Site Database(s) **EPA ID Number** 

**AVERY GREEN MOTORS (Continued)** 

1000372294

LUST S107997687

LUST

UST

U003895705

N/A

N/A

HAZNET:

Leak Detection:

Year: 1994

Gepaid: CAC000884288

**AVERY GREENE MOTORS** Contact:

Stock Inventor

Telephone: 000000000 Mailing Name: Not reported

Mailing Address: 800 ADMIRAL CALLAGHAN Mailing City, St, Zip: VALLEJO, CA 945900000

Gen County: Solano

TSD EPA ID: CAD004771168 TSD County: San Francisco

Waste Category: Other empty containers 30 gallons or more

Disposal Method: R01 .2750 Tons: Facility County: Solano

E18 **FAIRGROUNDS GAS STATION** 1610 FAIRGROUNDS DR NW 1/4-1/2 VALLEJO, CA 94590

0.449 mi.

2370 ft. Site 1 of 2 in cluster E

Relative: Higher

SOLANO CO. LUST:

Region: **SOLANO** Facility ID: 10972 Actual: Facility Status: Inactive 129 ft. Facility Phone: 707-647-1696

Program: 29S Inventory Number:

Inventory Type: LOP - Closed Site (128)

Not reported Inventory Description: Last service/permit exp: SITE VISITS Last service date: 09/09/98

F19 **TELL RENTALS INC** South 711 ADMIRAL CALLAGHAN LN

1/4-1/2 VALLEJO, CA 94591

0.449 mi.

2372 ft. Site 1 of 2 in cluster F

SOLANO CO. LUST: Relative:

Higher Region: **SOLANO** 

Facility ID: 10827 Actual: Facility Status: Inactive 109 ft. Facility Phone: 707-644-4438

> Program: 29S Inventory Number:

LOP - Closed Site (128) Inventory Type:

Inventory Description: Not reported

Last service/permit exp: REVIEW REPORTS / POST REM MONIT

Last service date: 05/19/98

SOLANO CO. UST:

MAP FINDINGS Map ID

Direction Distance

**EDR ID Number** Elevation Site Database(s) **EPA ID Number** 

**TELL RENTALS INC (Continued)** 

U003895705

Facility Id: 10827 Facility Status: Inactive Facility Phone: 707-644-4438

Program: 23U

Inventory Number:

Inventory Type: Underground Storage Tank (1)

Inventory Description: Not reported Permit Expire/Last service: Not reported Last Service Date: Not reported

Inventory Number:

Inventory Type: Underground Storage Tank (1)

Inventory Description: Not reported Permit Expire/Last service: Not reported Last Service Date: Not reported

F20 **TELL RENTALS** LUST S105194868 South 711 ADMRIAL CALLAGHAN LN N/A

1/4-1/2 VALLEJO, CA 94591

0.449 mi.

2372 ft. Site 2 of 2 in cluster F

LUST: Relative: STATE Region: Higher Global Id: T0609591159

Actual: Latitude: 38.124261 109 ft. Longitude: -122.228676 Case Type: LUST Cleanup Site

Status: Completed - Case Closed

Status Date: 07/02/2001

Lead Agency: SOLANO COUNTY LOP Case Worker: MCK SOLANO COUNTY LOP Local Agency:

48-0363 RB Case Number: LOC Case Number: 10827 File Location: Not reported Potential Media Affect: Soil Potential Contaminants of Concern: Gasoline Site History: Not reported

Click here to access the California GeoTracker records for this facility:

LUST:

Global Id: T0609591159

Contact Type: Local Agency Caseworker Contact Name: MISTY C. KALTREIDER Organization Name: SOLANO COUNTY LOP

Address: 675 TEXAS STREET, SUITE 5500

City: **FAIRFIELD** 

Email: mkaltreider@solanocounty.com

Phone Number: 7077843311

Global Id: T0609591159

Contact Type: Regional Board Caseworker Contact Name: MARY ROSE CASSA

Organization Name: SAN FRANCISCO BAY RWQCB (REGION 2)

MAP FINDINGS Map ID

Direction Distance

**EDR ID Number** Elevation Site Database(s) **EPA ID Number** 

**TELL RENTALS (Continued)** S105194868

Address: 1515 CLAY STREET

City: OAKLAND

mcassa@waterboards.ca.gov Email:

Phone Number: 5106222447

LUST:

Global Id: T0609591159

Action Type: Other

Date: 1950-01-01 00:00:00 Action: Leak Reported

LUST REG 2:

Region:

Facility Id: 48-0363 Facility Status: Case Closed Case Number: 10827 How Discovered: Tank Closure UNK Leak Cause:

Leak Source: UNK Date Leak Confirmed: Not reported

Oversight Program: LUST

Prelim. Site Assesment Wokplan Submitted: Not reported Preliminary Site Assesment Began: Not reported Pollution Characterization Began: Not reported Pollution Remediation Plan Submitted: Not reported Date Remediation Action Underway: Not reported Date Post Remedial Action Monitoring Began: Not reported

E21 **CHEVRON** HIST CORTESE S104493350

**1610 FAIRGROUNDS** NW 1/4-1/2 VALLEJO, CA

0.452 mi.

2385 ft. Site 2 of 2 in cluster E

CORTESE: Relative:

CORTESE Region: Higher Facility County Code: 48 Actual: Reg By: LTNKA 128 ft. Reg Id: 48-0031

LUST:

STATE Region: Global Id: T0609500029 Latitude: 38.145152 Longitude: -122.2347

LUST Cleanup Site Case Type: Completed - Case Closed Status:

Status Date: 09/09/1998

SOLANO COUNTY LOP Lead Agency:

Case Worker: MCK

SOLANO COUNTY LOP Local Agency:

RB Case Number: 48-0031 LOC Case Number: 10972 File Location: Not reported

Potential Media Affect: Other Groundwater (uses other than drinking water) LUST

N/A

Map ID MAP FINDINGS

Direction Distance

Elevation Site Database(s) EPA ID Number

CHEVRON (Continued) S104493350

Potential Contaminants of Concern: Gasoline Site History: Not reported

Click here to access the California GeoTracker records for this facility:

LUST:

Global Id: T0609500029

Contact Type: Local Agency Caseworker
Contact Name: MISTY C. KALTREIDER
Organization Name: SOLANO COUNTY LOP

Address: 675 TEXAS STREET, SUITE 5500

City: FAIRFIELD

Email: mkaltreider@solanocounty.com

Phone Number: 7077843311

Global Id: T0609500029

Contact Type: Regional Board Caseworker
Contact Name: MARY ROSE CASSA

Organization Name: SAN FRANCISCO BAY RWQCB (REGION 2)

Address: 1515 CLAY STREET

City: OAKLAND

Email: mcassa@waterboards.ca.gov

Phone Number: 5106222447

LUST:

Global Id: T0609500029

Action Type: Other

 Date:
 1950-01-01 00:00:00

 Action:
 Leak Discovery

Global Id: T0609500029

Action Type: Other

 Date:
 1950-01-01 00:00:00

 Action:
 Leak Stopped

Global Id: T0609500029

Action Type: Other

 Date:
 1950-01-01 00:00:00

 Action:
 Leak Reported

LUST REG 2:

Region: 2
Facility Id: 48-0031
Facility Status: Case Closed
Case Number: 10972
How Discovered: Tank Closure
Leak Cause: Structure Failure

Leak Source: Tank
Date Leak Confirmed: Not reported
Oversight Program: LUST

Prelim. Site Assesment Wokplan Submitted:
Preliminary Site Assesment Began:
Pollution Characterization Began:
Pollution Remediation Plan Submitted:
Date Remediation Action Underway:
Not reported
Not reported
Date Post Remedial Action Monitoring Began: 7/20/1998

**EDR ID Number** 

Count: 12 records. ORPHAN SUMMARY

City	EDR ID	Site Name	Site Address	Zip	Database(s)
AMERICAN CANYON	S106090541	NAPA COUNTY - ENVIRONMENTAL MGMT	10 AMERICAN CYN	94589	HAZNET
SOLANO COUNTY	S100634237	SOLANO COUNTY/EMERGENCY RESPONSE O	SOLANO COUNTY	00000	HAZNET
SOLANO COUNTY	S106800369	SOLANO COUNTY STORM WATER	STORMWATER MANAGEMENT SYSTEMS	0	NPDES, WDS
VALLEJO	U003996068	AVILLA RANCH	RT 1	94589	UST
VALLEJO	1004676331	CALTRANS DIST 4	RTE 37 PM 10 R112 FROM MINI DR	94589	RCRA-SQG
VALLEJO	S105960444	CALIFORNIA IRON WORKS/CALTRANS	227-229 CHABOT ROAD, STATE RT.	94589	CA BOND EXP. PLAN
VALLEJO	1006832425	UNOCAL	233 FAIRGROUNDS DR	94589	FINDS, UST
VALLEJO	A100337332	SUTTER SOLANO MEDICAL CTR	HOSPITAL		AST
VALLEJO	1000256369	MARINE WORLD PARKWAY	MARINE WORLD PARKWAY	94589	RCRA-SQG, FINDS
VALLEJO	A100340518	6 FLAGS DISCOVERY KINGDOM	MARINE WORLD		AST
VALLEJO	S107261690	FORMER SIGNAL/STANDARD OIL	MINI DR & HWY 37	94589	LUST
VALLEJO	A100337660	SOLANO COUNTY	VIRGINIA		AST

To maintain currency of the following federal and state databases, EDR contacts the appropriate governmental agency on a monthly or quarterly basis, as required.

**Number of Days to Update:** Provides confirmation that EDR is reporting records that have been updated within 90 days from the date the government agency made the information available to the public.

## STANDARD ENVIRONMENTAL RECORDS

### Federal NPL site list

NPL: National Priority List

National Priorities List (Superfund). The NPL is a subset of CERCLIS and identifies over 1,200 sites for priority cleanup under the Superfund Program. NPL sites may encompass relatively large areas. As such, EDR provides polygon coverage for over 1,000 NPL site boundaries produced by EPA's Environmental Photographic Interpretation Center (EPIC) and regional EPA offices.

Date of Government Version: 06/30/2011 Source: EPA
Date Data Arrived at EDR: 07/12/2011 Telephone: N/A

Number of Days to Update: 79 Next Scheduled EDR Contact: 10/24/2011
Data Release Frequency: Quarterly

**NPL Site Boundaries** 

Sources

EPA's Environmental Photographic Interpretation Center (EPIC)

Telephone: 202-564-7333

EPA Region 1 EPA Region 6

Telephone 617-918-1143 Telephone: 214-655-6659

EPA Region 3 EPA Region 7

Telephone 215-814-5418 Telephone: 913-551-7247

EPA Region 4 EPA Region 8

Telephone 404-562-8033 Telephone: 303-312-6774

EPA Region 5 EPA Region 9

Telephone 312-886-6686 Telephone: 415-947-4246

EPA Region 10

Telephone 206-553-8665

Proposed NPL: Proposed National Priority List Sites

A site that has been proposed for listing on the National Priorities List through the issuance of a proposed rule in the Federal Register. EPA then accepts public comments on the site, responds to the comments, and places on the NPL those sites that continue to meet the requirements for listing.

Date of Government Version: 06/30/2011 Source: EPA
Date Data Arrived at EDR: 07/12/2011 Telephone: N/A

Number of Days to Update: 79 Next Scheduled EDR Contact: 10/24/2011
Data Release Frequency: Quarterly

NPL LIENS: Federal Superfund Liens

Federal Superfund Liens. Under the authority granted the USEPA by CERCLA of 1980, the USEPA has the authority to file liens against real property in order to recover remedial action expenditures or when the property owner received notification of potential liability. USEPA compiles a listing of filed notices of Superfund Liens.

Date of Government Version: 10/15/1991 Date Data Arrived at EDR: 02/02/1994 Date Made Active in Reports: 03/30/1994

Number of Days to Update: 56

Source: EPA Telephone: 202-564-4267

Telephone: 202-564-4267 Last EDR Contact: 08/15/2011

Next Scheduled EDR Contact: 11/28/2011 Data Release Frequency: No Update Planned

### Federal Delisted NPL site list

**DELISTED NPL: National Priority List Deletions** 

The National Oil and Hazardous Substances Pollution Contingency Plan (NCP) establishes the criteria that the EPA uses to delete sites from the NPL. In accordance with 40 CFR 300.425.(e), sites may be deleted from the NPL where no further response is appropriate.

Date of Government Version: 06/30/2011 Date Data Arrived at EDR: 07/12/2011 Date Made Active in Reports: 09/29/2011

Number of Days to Update: 79

Source: EPA Telephone: N/A

Last EDR Contact: 07/12/2011

Next Scheduled EDR Contact: 10/24/2011 Data Release Frequency: Quarterly

#### Federal CERCLIS list

CERCLIS: Comprehensive Environmental Response, Compensation, and Liability Information System

CERCLIS contains data on potentially hazardous waste sites that have been reported to the USEPA by states, municipalities, private companies and private persons, pursuant to Section 103 of the Comprehensive Environmental Response, Compensation, and Liability Act (CERCLA). CERCLIS contains sites which are either proposed to or on the National Priorities List (NPL) and sites which are in the screening and assessment phase for possible inclusion on the NPL.

Date of Government Version: 02/25/2011 Date Data Arrived at EDR: 03/01/2011 Date Made Active in Reports: 05/02/2011

Number of Days to Update: 62

Source: EPA

Telephone: 703-412-9810 Last EDR Contact: 09/01/2011

Next Scheduled EDR Contact: 12/12/2011 Data Release Frequency: Quarterly

FEDERAL FACILITY: Federal Facility Site Information listing

A listing of National Priority List (NPL) and Base Realignment and Closure (BRAC) sites found in the Comprehensive Environmental Response, Compensation and Liability Information System (CERCLIS) Database where EPAa??s Federal Facilities Restoration and Reuse Office is involved in cleanup activities.

Date of Government Version: 12/10/2010 Date Data Arrived at EDR: 01/11/2011 Date Made Active in Reports: 02/16/2011

Number of Days to Update: 36

Source: Environmental Protection Agency

Telephone: 703-603-8704 Last EDR Contact: 07/15/2011

Next Scheduled EDR Contact: 10/24/2011 Data Release Frequency: Varies

### Federal CERCLIS NFRAP site List

CERCLIS-NFRAP: CERCLIS No Further Remedial Action Planned

Archived sites are sites that have been removed and archived from the inventory of CERCLIS sites. Archived status indicates that, to the best of EPA's knowledge, assessment at a site has been completed and that EPA has determined no further steps will be taken to list this site on the National Priorities List (NPL), unless information indicates this decision was not appropriate or other considerations require a recommendation for listing at a later time. This decision does not necessarily mean that there is no hazard associated with a given site; it only means that, based upon available information, the location is not judged to be a potential NPL site.

Date of Government Version: 02/25/2011 Date Data Arrived at EDR: 03/01/2011 Date Made Active in Reports: 05/02/2011

Number of Days to Update: 62

Source: EPA

Telephone: 703-412-9810 Last EDR Contact: 09/01/2011

Next Scheduled EDR Contact: 12/12/2011 Data Release Frequency: Quarterly

### Federal RCRA CORRACTS facilities list

CORRACTS: Corrective Action Report

CORRACTS identifies hazardous waste handlers with RCRA corrective action activity.

Date of Government Version: 03/09/2011 Date Data Arrived at EDR: 03/15/2011 Date Made Active in Reports: 06/14/2011

Number of Days to Update: 91

Source: EPA

Telephone: 800-424-9346 Last EDR Contact: 08/15/2011

Next Scheduled EDR Contact: 11/28/2011 Data Release Frequency: Quarterly

### Federal RCRA non-CORRACTS TSD facilities list

RCRA-TSDF: RCRA - Treatment, Storage and Disposal

RCRAInfo is EPA's comprehensive information system, providing access to data supporting the Resource Conservation and Recovery Act (RCRA) of 1976 and the Hazardous and Solid Waste Amendments (HSWA) of 1984. The database includes selective information on sites which generate, transport, store, treat and/or dispose of hazardous waste as defined by the Resource Conservation and Recovery Act (RCRA). Transporters are individuals or entities that move hazardous waste from the generator offsite to a facility that can recycle, treat, store, or dispose of the waste. TSDFs treat, store, or dispose of the waste.

Date of Government Version: 06/15/2011 Date Data Arrived at EDR: 07/07/2011

Date Made Active in Reports: 08/08/2011 Number of Days to Update: 32

Source: Environmental Protection Agency

Telephone: (415) 495-8895 Last EDR Contact: 10/05/2011

Next Scheduled EDR Contact: 01/16/2012 Data Release Frequency: Quarterly

### Federal RCRA generators list

RCRA-LQG: RCRA - Large Quantity Generators

RCRAInfo is EPA's comprehensive information system, providing access to data supporting the Resource Conservation and Recovery Act (RCRA) of 1976 and the Hazardous and Solid Waste Amendments (HSWA) of 1984. The database includes selective information on sites which generate, transport, store, treat and/or dispose of hazardous waste as defined by the Resource Conservation and Recovery Act (RCRA). Large quantity generators (LQGs) generate over 1,000 kilograms (kg) of hazardous waste, or over 1 kg of acutely hazardous waste per month.

Date of Government Version: 06/15/2011 Date Data Arrived at EDR: 07/07/2011 Date Made Active in Reports: 08/08/2011 Number of Days to Update: 32

Source: Environmental Protection Agency Telephone: (415) 495-8895

Last EDR Contact: 10/05/2011

Next Scheduled EDR Contact: 01/16/2012 Data Release Frequency: Quarterly

RCRA-SQG: RCRA - Small Quantity Generators

RCRAInfo is EPA's comprehensive information system, providing access to data supporting the Resource Conservation and Recovery Act (RCRA) of 1976 and the Hazardous and Solid Waste Amendments (HSWA) of 1984. The database includes selective information on sites which generate, transport, store, treat and/or dispose of hazardous waste as defined by the Resource Conservation and Recovery Act (RCRA). Small quantity generators (SQGs) generate between 100 kg and 1,000 kg of hazardous waste per month.

Date of Government Version: 06/15/2011 Date Data Arrived at EDR: 07/07/2011 Date Made Active in Reports: 08/08/2011 Number of Days to Update: 32

Source: Environmental Protection Agency

Telephone: (415) 495-8895 Last EDR Contact: 10/05/2011

Next Scheduled EDR Contact: 01/16/2012 Data Release Frequency: Quarterly

Source: Environmental Protection Agency

RCRA-CESQG: RCRA - Conditionally Exempt Small Quantity Generators

RCRAInfo is EPA's comprehensive information system, providing access to data supporting the Resource Conservation and Recovery Act (RCRA) of 1976 and the Hazardous and Solid Waste Amendments (HSWA) of 1984. The database includes selective information on sites which generate, transport, store, treat and/or dispose of hazardous waste as defined by the Resource Conservation and Recovery Act (RCRA). Conditionally exempt small quantity generators (CESQGs) generate less than 100 kg of hazardous waste, or less than 1 kg of acutely hazardous waste per month.

Date of Government Version: 06/15/2011 Date Data Arrived at EDR: 07/07/2011 Date Made Active in Reports: 08/08/2011

Telephone: (415) 495-8895

Last EDR Contact: 10/05/2011

Number of Days to Update: 32 Next Scheduled EDR Contact: 01/16/2012

Data Release Frequency: Varies

### Federal institutional controls / engineering controls registries

US ENG CONTROLS: Engineering Controls Sites List

A listing of sites with engineering controls in place. Engineering controls include various forms of caps, building foundations, liners, and treatment methods to create pathway elimination for regulated substances to enter environmental media or effect human health.

Date of Government Version: 03/16/2011 Date Data Arrived at EDR: 03/25/2011 Date Made Active in Reports: 06/14/2011

Number of Days to Update: 81

Source: Environmental Protection Agency

Telephone: 703-603-0695 Last EDR Contact: 09/12/2011

Next Scheduled EDR Contact: 12/26/2011 Data Release Frequency: Varies

US INST CONTROL: Sites with Institutional Controls

A listing of sites with institutional controls in place. Institutional controls include administrative measures, such as groundwater use restrictions, construction restrictions, property use restrictions, and post remediation care requirements intended to prevent exposure to contaminants remaining on site. Deed restrictions are generally required as part of the institutional controls.

Date of Government Version: 03/16/2011 Date Data Arrived at EDR: 03/25/2011 Date Made Active in Reports: 06/14/2011

Number of Days to Update: 81

Source: Environmental Protection Agency

Telephone: 703-603-0695 Last EDR Contact: 09/12/2011

Next Scheduled EDR Contact: 12/26/2011 Data Release Frequency: Varies

### Federal ERNS list

ERNS: Emergency Response Notification System

Emergency Response Notification System. ERNS records and stores information on reported releases of oil and hazardous substances.

Date of Government Version: 07/05/2011 Date Data Arrived at EDR: 07/05/2011 Date Made Active in Reports: 09/29/2011

Number of Days to Update: 86

Source: National Response Center, United States Coast Guard

Telephone: 202-267-2180 Last EDR Contact: 10/04/2011

Next Scheduled EDR Contact: 01/16/2012 Data Release Frequency: Annually

## State- and tribal - equivalent NPL

RESPONSE: State Response Sites

Identifies confirmed release sites where DTSC is involved in remediation, either in a lead or oversight capacity. These confirmed release sites are generally high-priority and high potential risk.

Date of Government Version: 08/09/2011 Date Data Arrived at EDR: 08/09/2011 Date Made Active in Reports: 09/09/2011

Number of Days to Update: 31

Source: Department of Toxic Substances Control

Telephone: 916-323-3400 Last EDR Contact: 09/15/2011

Next Scheduled EDR Contact: 11/21/2011
Data Release Frequency: Quarterly

### State- and tribal - equivalent CERCLIS

ENVIROSTOR: EnviroStor Database

The Department of Toxic Substances Control's (DTSC's) Site Mitigation and Brownfields Reuse Program's (SMBRP's) EnviroStor database identifes sites that have known contamination or sites for which there may be reasons to investigate further. The database includes the following site types: Federal Superfund sites (National Priorities List (NPL)); State Response, including Military Facilities and State Superfund; Voluntary Cleanup; and School sites. EnviroStor provides similar information to the information that was available in CalSites, and provides additional site information, including, but not limited to, identification of formerly-contaminated properties that have been released for reuse, properties where environmental deed restrictions have been recorded to prevent inappropriate land uses, and risk characterization information that is used to assess potential impacts to public health and the environment at contaminated sites.

Date of Government Version: 08/09/2011 Date Data Arrived at EDR: 08/09/2011 Date Made Active in Reports: 09/09/2011

Number of Days to Update: 31

Source: Department of Toxic Substances Control

Telephone: 916-323-3400 Last EDR Contact: 09/15/2011

Next Scheduled EDR Contact: 11/21/2011 Data Release Frequency: Quarterly

### State and tribal landfill and/or solid waste disposal site lists

SWF/LF (SWIS): Solid Waste Information System

Active, Closed and Inactive Landfills. SWF/LF records typically contain an inventory of solid waste disposal facilities or landfills. These may be active or inactive facilities or open dumps that failed to meet RCRA Section 4004 criteria for solid waste landfills or disposal sites.

Date of Government Version: 08/22/2011 Date Data Arrived at EDR: 08/24/2011 Date Made Active in Reports: 10/03/2011

Number of Days to Update: 40

Source: Department of Resources Recycling and Recovery

Telephone: 916-341-6320 Last EDR Contact: 08/24/2011

Next Scheduled EDR Contact: 12/05/2011 Data Release Frequency: Quarterly

### State and tribal leaking storage tank lists

LUST REG 9: Leaking Underground Storage Tank Report

Orange, Riverside, San Diego counties. For more current information, please refer to the State Water Resources Control Board's LUST database.

Date of Government Version: 03/01/2001 Date Data Arrived at EDR: 04/23/2001 Date Made Active in Reports: 05/21/2001

Number of Days to Update: 28

Source: California Regional Water Quality Control Board San Diego Region (9)

Telephone: 858-637-5595 Last EDR Contact: 09/26/2011

Next Scheduled EDR Contact: 01/09/2012 Data Release Frequency: No Update Planned

LUST REG 7: Leaking Underground Storage Tank Case Listing

Leaking Underground Storage Tank locations. Imperial, Riverside, San Diego, Santa Barbara counties.

Date of Government Version: 02/26/2004 Date Data Arrived at EDR: 02/26/2004 Date Made Active in Reports: 03/24/2004

Number of Days to Update: 27

Source: California Regional Water Quality Control Board Colorado River Basin Region (7)

Telephone: 760-776-8943 Last EDR Contact: 08/01/2011

Next Scheduled EDR Contact: 11/14/2011 Data Release Frequency: No Update Planned

LUST REG 6V: Leaking Underground Storage Tank Case Listing

Leaking Underground Storage Tank locations. Inyo, Kern, Los Angeles, Mono, San Bernardino counties.

Date of Government Version: 06/07/2005 Date Data Arrived at EDR: 06/07/2005 Date Made Active in Reports: 06/29/2005

Number of Days to Update: 22

Source: California Regional Water Quality Control Board Victorville Branch Office (6)

Telephone: 760-241-7365 Last EDR Contact: 09/12/2011

Next Scheduled EDR Contact: 12/26/2011 Data Release Frequency: No Update Planned

LUST REG 6L: Leaking Underground Storage Tank Case Listing

For more current information, please refer to the State Water Resources Control Board's LUST database.

Date of Government Version: 09/09/2003 Date Data Arrived at EDR: 09/10/2003 Date Made Active in Reports: 10/07/2003

Number of Days to Update: 27

Source: California Regional Water Quality Control Board Lahontan Region (6)

Telephone: 530-542-5572 Last EDR Contact: 09/12/2011

Next Scheduled EDR Contact: 12/26/2011 Data Release Frequency: No Update Planned

LUST REG 5: Leaking Underground Storage Tank Database

Leaking Underground Storage Tank locations. Alameda, Alpine, Amador, Butte, Colusa, Contra Costa, Calveras, El Dorado, Fresno, Glenn, Kern, Kings, Lake, Lassen, Madera, Mariposa, Merced, Modoc, Napa, Nevada, Placer, Plumas, Sacramento, San Joaquin, Shasta, Solano, Stanislaus, Sutter, Tehama, Tulare, Tuolumne, Yolo, Yuba counties.

Date of Government Version: 07/01/2008 Date Data Arrived at EDR: 07/22/2008 Date Made Active in Reports: 07/31/2008

Number of Days to Update: 9

Source: California Regional Water Quality Control Board Central Valley Region (5)

Telephone: 916-464-4834 Last EDR Contact: 07/01/2011

Next Scheduled EDR Contact: 10/17/2011 Data Release Frequency: Quarterly

### LUST REG 4: Underground Storage Tank Leak List

Los Angeles, Ventura counties. For more current information, please refer to the State Water Resources Control Board's LUST database.

Date of Government Version: 09/07/2004 Date Data Arrived at EDR: 09/07/2004 Date Made Active in Reports: 10/12/2004

Number of Days to Update: 35

Source: California Regional Water Quality Control Board Los Angeles Region (4)

Telephone: 213-576-6710 Last EDR Contact: 09/06/2011

Next Scheduled EDR Contact: 12/19/2011 Data Release Frequency: No Update Planned

### LUST REG 3: Leaking Underground Storage Tank Database

Leaking Underground Storage Tank locations. Monterey, San Benito, San Luis Obispo, Santa Barbara, Santa Cruz counties.

Date of Government Version: 05/19/2003 Date Data Arrived at EDR: 05/19/2003 Date Made Active in Reports: 06/02/2003

Number of Days to Update: 14

Source: California Regional Water Quality Control Board Central Coast Region (3)

Telephone: 805-542-4786 Last EDR Contact: 07/18/2011

Next Scheduled EDR Contact: 10/31/2011 Data Release Frequency: No Update Planned

#### LUST REG 2: Fuel Leak List

Leaking Underground Storage Tank locations. Alameda, Contra Costa, Marin, Napa, San Francisco, San Mateo, Santa Clara, Solano, Sonoma counties.

Date of Government Version: 09/30/2004 Date Data Arrived at EDR: 10/20/2004 Date Made Active in Reports: 11/19/2004

Number of Days to Update: 30

Source: California Regional Water Quality Control Board San Francisco Bay Region (2)

Telephone: 510-622-2433 Last EDR Contact: 09/19/2011

Next Scheduled EDR Contact: 01/02/2012 Data Release Frequency: Quarterly

## LUST REG 1: Active Toxic Site Investigation

Del Norte, Humboldt, Lake, Mendocino, Modoc, Siskiyou, Sonoma, Trinity counties. For more current information, please refer to the State Water Resources Control Board's LUST database.

Date of Government Version: 02/01/2001 Date Data Arrived at EDR: 02/28/2001 Date Made Active in Reports: 03/29/2001

Number of Days to Update: 29

Source: California Regional Water Quality Control Board North Coast (1)

Telephone: 707-570-3769 Last EDR Contact: 08/01/2011

Next Scheduled EDR Contact: 11/14/2011 Data Release Frequency: No Update Planned

### LUST: Geotracker's Leaking Underground Fuel Tank Report

Leaking Underground Storage Tank Incident Reports. LUST records contain an inventory of reported leaking underground storage tank incidents. Not all states maintain these records, and the information stored varies by state. For more information on a particular leaking underground storage tank sites, please contact the appropriate regulatory agency.

Date of Government Version: 08/09/2011 Date Data Arrived at EDR: 08/11/2011 Date Made Active in Reports: 09/12/2011

Number of Days to Update: 32

Source: State Water Resources Control Board

Telephone: see region list Last EDR Contact: 09/20/2011

Next Scheduled EDR Contact: 01/02/2012 Data Release Frequency: Quarterly

### LUST REG 8: Leaking Underground Storage Tanks

California Regional Water Quality Control Board Santa Ana Region (8). For more current information, please refer to the State Water Resources Control Board's LUST database.

Date of Government Version: 02/14/2005 Date Data Arrived at EDR: 02/15/2005 Date Made Active in Reports: 03/28/2005

Number of Days to Update: 41

Source: California Regional Water Quality Control Board Santa Ana Region (8)

Telephone: 909-782-4496 Last EDR Contact: 08/15/2011

Next Scheduled EDR Contact: 11/28/2011 Data Release Frequency: Varies

SLIC: Statewide SLIC Cases

The SLIC (Spills, Leaks, Investigations and Cleanup) program is designed to protect and restore water quality

from spills, leaks, and similar discharges.

Date of Government Version: 08/09/2011 Date Data Arrived at EDR: 08/11/2011 Date Made Active in Reports: 09/12/2011

Number of Days to Update: 32

Source: State Water Resources Control Board

Telephone: 866-480-1028 Last EDR Contact: 09/20/2011

Next Scheduled EDR Contact: 01/02/2012

Data Release Frequency: Varies

SLIC REG 1: Active Toxic Site Investigations

The SLIC (Spills, Leaks, Investigations and Cleanup) program is designed to protect and restore water quality

from spills, leaks, and similar discharges.

Date of Government Version: 04/03/2003 Date Data Arrived at EDR: 04/07/2003 Date Made Active in Reports: 04/25/2003

Number of Days to Update: 18

Source: California Regional Water Quality Control Board, North Coast Region (1)

Telephone: 707-576-2220 Last EDR Contact: 08/01/2011

Next Scheduled EDR Contact: 11/14/2011 Data Release Frequency: No Update Planned

SLIC REG 2: Spills, Leaks, Investigation & Cleanup Cost Recovery Listing

The SLIC (Spills, Leaks, Investigations and Cleanup) program is designed to protect and restore water quality

from spills, leaks, and similar discharges.

Date of Government Version: 09/30/2004 Date Data Arrived at EDR: 10/20/2004 Date Made Active in Reports: 11/19/2004

Number of Days to Update: 30

Source: Regional Water Quality Control Board San Francisco Bay Region (2)

Telephone: 510-286-0457 Last EDR Contact: 09/19/2011

Next Scheduled EDR Contact: 01/02/2012 Data Release Frequency: Quarterly

SLIC REG 3: Spills, Leaks, Investigation & Cleanup Cost Recovery Listing

The SLIC (Spills, Leaks, Investigations and Cleanup) program is designed to protect and restore water quality

from spills, leaks, and similar discharges.

Date of Government Version: 05/18/2006 Date Data Arrived at EDR: 05/18/2006 Date Made Active in Reports: 06/15/2006

Number of Days to Update: 28

Source: California Regional Water Quality Control Board Central Coast Region (3)

Telephone: 805-549-3147 Last EDR Contact: 07/18/2011

Next Scheduled EDR Contact: 10/31/2011 Data Release Frequency: Semi-Annually

SLIC REG 4: Spills, Leaks, Investigation & Cleanup Cost Recovery Listing

The SLIC (Spills, Leaks, Investigations and Cleanup) program is designed to protect and restore water quality

from spills, leaks, and similar discharges.

Date of Government Version: 11/17/2004 Date Data Arrived at EDR: 11/18/2004 Date Made Active in Reports: 01/04/2005

Number of Days to Update: 47

Source: Region Water Quality Control Board Los Angeles Region (4)

Telephone: 213-576-6600 Last EDR Contact: 07/01/2011

Next Scheduled EDR Contact: 10/17/2011 Data Release Frequency: Varies

SLIC REG 5: Spills, Leaks, Investigation & Cleanup Cost Recovery Listing

The SLIC (Spills, Leaks, Investigations and Cleanup) program is designed to protect and restore water quality

from spills, leaks, and similar discharges.

Date of Government Version: 04/01/2005 Date Data Arrived at EDR: 04/05/2005 Date Made Active in Reports: 04/21/2005

Number of Days to Update: 16

Source: Regional Water Quality Control Board Central Valley Region (5)

Telephone: 916-464-3291 Last EDR Contact: 09/12/2011

Next Scheduled EDR Contact: 12/26/2011 Data Release Frequency: Semi-Annually

SLIC REG 6V: Spills, Leaks, Investigation & Cleanup Cost Recovery Listing

The SLIC (Spills, Leaks, Investigations and Cleanup) program is designed to protect and restore water quality

from spills, leaks, and similar discharges.

Date of Government Version: 05/24/2005 Date Data Arrived at EDR: 05/25/2005 Date Made Active in Reports: 06/16/2005

Number of Days to Update: 22

Source: Regional Water Quality Control Board, Victorville Branch

Telephone: 619-241-6583 Last EDR Contact: 08/15/2011

Next Scheduled EDR Contact: 11/28/2011 Data Release Frequency: Semi-Annually

SLIC REG 6L: SLIC Sites

The SLIC (Spills, Leaks, Investigations and Cleanup) program is designed to protect and restore water quality

from spills, leaks, and similar discharges.

Date of Government Version: 09/07/2004 Date Data Arrived at EDR: 09/07/2004 Date Made Active in Reports: 10/12/2004

Number of Days to Update: 35

Source: California Regional Water Quality Control Board, Lahontan Region

Telephone: 530-542-5574 Last EDR Contact: 08/15/2011

Next Scheduled EDR Contact: 11/28/2011 Data Release Frequency: No Update Planned

SLIC REG 7: SLIC List

The SLIC (Spills, Leaks, Investigations and Cleanup) program is designed to protect and restore water quality

from spills, leaks, and similar discharges.

Date of Government Version: 11/24/2004 Date Data Arrived at EDR: 11/29/2004 Date Made Active in Reports: 01/04/2005

Number of Days to Update: 36

Source: California Regional Quality Control Board, Colorado River Basin Region

Telephone: 760-346-7491 Last EDR Contact: 08/01/2011

Next Scheduled EDR Contact: 11/14/2011
Data Release Frequency: No Update Planned

SLIC REG 8: Spills, Leaks, Investigation & Cleanup Cost Recovery Listing

The SLIC (Spills, Leaks, Investigations and Cleanup) program is designed to protect and restore water quality

from spills, leaks, and similar discharges.

Date of Government Version: 04/03/2008 Date Data Arrived at EDR: 04/03/2008 Date Made Active in Reports: 04/14/2008

Number of Days to Update: 11

Source: California Region Water Quality Control Board Santa Ana Region (8)

Telephone: 951-782-3298 Last EDR Contact: 09/12/2011

Next Scheduled EDR Contact: 12/26/2011 Data Release Frequency: Semi-Annually

SLIC REG 9: Spills, Leaks, Investigation & Cleanup Cost Recovery Listing

The SLIC (Spills, Leaks, Investigations and Cleanup) program is designed to protect and restore water quality

from spills, leaks, and similar discharges.

Date of Government Version: 09/10/2007 Date Data Arrived at EDR: 09/11/2007 Date Made Active in Reports: 09/28/2007

Number of Days to Update: 17

Source: California Regional Water Quality Control Board San Diego Region (9)

Telephone: 858-467-2980 Last EDR Contact: 08/08/2011

Next Scheduled EDR Contact: 11/21/2011 Data Release Frequency: Annually

INDIAN LUST R10: Leaking Underground Storage Tanks on Indian Land LUSTs on Indian land in Alaska, Idaho, Oregon and Washington.

Date of Government Version: 08/04/2011 Date Data Arrived at EDR: 08/05/2011 Date Made Active in Reports: 09/13/2011

Number of Days to Update: 39

Source: EPA Region 10 Telephone: 206-553-2857 Last EDR Contact: 08/01/2011

Next Scheduled EDR Contact: 11/14/2011 Data Release Frequency: Quarterly

INDIAN LUST R1: Leaking Underground Storage Tanks on Indian Land
A listing of leaking underground storage tank locations on Indian Land.

Date of Government Version: 05/05/2011 Date Data Arrived at EDR: 08/02/2011 Date Made Active in Reports: 09/13/2011

Number of Days to Update: 42

Source: EPA Region 1 Telephone: 617-918-1313 Last EDR Contact: 08/02/2011

Next Scheduled EDR Contact: 11/14/2011 Data Release Frequency: Varies

INDIAN LUST R8: Leaking Underground Storage Tanks on Indian Land

LUSTs on Indian land in Colorado, Montana, North Dakota, South Dakota, Utah and Wyoming.

Date of Government Version: 08/18/2011 Date Data Arrived at EDR: 08/19/2011 Date Made Active in Reports: 09/13/2011

Number of Days to Update: 25

Source: EPA Region 8 Telephone: 303-312-6271 Last EDR Contact: 08/01/2011

Next Scheduled EDR Contact: 11/14/2011 Data Release Frequency: Quarterly

INDIAN LUST R6: Leaking Underground Storage Tanks on Indian Land LUSTs on Indian land in New Mexico and Oklahoma.

Date of Government Version: 05/10/2011 Date Data Arrived at EDR: 05/11/2011 Date Made Active in Reports: 06/14/2011

Number of Days to Update: 34

Source: EPA Region 6 Telephone: 214-665-6597 Last EDR Contact: 08/01/2011

Next Scheduled EDR Contact: 11/14/2011 Data Release Frequency: Varies

INDIAN LUST R4: Leaking Underground Storage Tanks on Indian Land LUSTs on Indian land in Florida, Mississippi and North Carolina.

Date of Government Version: 08/11/2011 Date Data Arrived at EDR: 08/12/2011 Date Made Active in Reports: 09/13/2011

Number of Days to Update: 32

Source: EPA Region 4 Telephone: 404-562-8677 Last EDR Contact: 08/01/2011

Next Scheduled EDR Contact: 11/14/2011 Data Release Frequency: Semi-Annually

INDIAN LUST R9: Leaking Underground Storage Tanks on Indian Land LUSTs on Indian land in Arizona, California, New Mexico and Nevada

Date of Government Version: 01/31/2011 Date Data Arrived at EDR: 02/01/2011 Date Made Active in Reports: 03/21/2011

Number of Days to Update: 48

Source: Environmental Protection Agency

Telephone: 415-972-3372 Last EDR Contact: 08/01/2011

Next Scheduled EDR Contact: 11/14/2011 Data Release Frequency: Quarterly

INDIAN LUST R7: Leaking Underground Storage Tanks on Indian Land LUSTs on Indian land in Iowa, Kansas, and Nebraska

Date of Government Version: 02/16/2011 Date Data Arrived at EDR: 06/02/2011 Date Made Active in Reports: 09/13/2011

Number of Days to Update: 103

Source: EPA Region 7 Telephone: 913-551-7003 Last EDR Contact: 08/02/2011

Next Scheduled EDR Contact: 11/14/2011 Data Release Frequency: Varies

State and tribal registered storage tank lists

UST: Active UST Facilities

Active UST facilities gathered from the local regulatory agencies

Date of Government Version: 08/09/2011 Date Data Arrived at EDR: 08/11/2011 Date Made Active in Reports: 09/09/2011

Number of Days to Update: 29

Source: SWRCB Telephone: 916-480-1028 Last EDR Contact: 09/20/2011

Next Scheduled EDR Contact: 01/02/2012 Data Release Frequency: Semi-Annually

AST: Aboveground Petroleum Storage Tank Facilities

Registered Aboveground Storage Tanks.

Date of Government Version: 08/01/2009 Date Data Arrived at EDR: 09/10/2009 Date Made Active in Reports: 10/01/2009

Number of Days to Update: 21

Source: State Water Resources Control Board

Telephone: 916-341-5712 Last EDR Contact: 07/08/2011

Next Scheduled EDR Contact: 10/24/2011 Data Release Frequency: Quarterly

INDIAN UST R10: Underground Storage Tanks on Indian Land

The Indian Underground Storage Tank (UST) database provides information about underground storage tanks on Indian Lord in EDA Parison 10 (Alaska, Idaha, Organ) Washington, and Tribal National)

land in EPA Region 10 (Alaska, Idaho, Oregon, Washington, and Tribal Nations).

Date of Government Version: 08/04/2011 Date Data Arrived at EDR: 08/05/2011 Date Made Active in Reports: 09/13/2011

Number of Days to Update: 39

Source: EPA Region 10 Telephone: 206-553-2857 Last EDR Contact: 08/01/2011

Next Scheduled EDR Contact: 11/14/2011 Data Release Frequency: Quarterly

INDIAN UST R9: Underground Storage Tanks on Indian Land

The Indian Underground Storage Tank (UST) database provides information about underground storage tanks on Indian land in EPA Region 9 (Arizona, California, Hawaii, Nevada, the Pacific Islands, and Tribal Nations).

Date of Government Version: 08/04/2011 Date Data Arrived at EDR: 08/05/2011 Date Made Active in Reports: 09/13/2011

Number of Days to Update: 39

Source: EPA Region 9 Telephone: 415-972-3368 Last EDR Contact: 08/01/2011

Next Scheduled EDR Contact: 11/14/2011 Data Release Frequency: Quarterly

INDIAN UST R8: Underground Storage Tanks on Indian Land

The Indian Underground Storage Tank (UST) database provides information about underground storage tanks on Indian land in EPA Region 8 (Colorado, Montana, North Dakota, South Dakota, Utah, Wyoming and 27 Tribal Nations).

Date of Government Version: 08/18/2011 Date Data Arrived at EDR: 08/19/2011 Date Made Active in Reports: 09/13/2011

Number of Days to Update: 25

Source: EPA Region 8 Telephone: 303-312-6137 Last EDR Contact: 08/01/2011

Next Scheduled EDR Contact: 11/14/2011 Data Release Frequency: Quarterly

INDIAN UST R7: Underground Storage Tanks on Indian Land

The Indian Underground Storage Tank (UST) database provides information about underground storage tanks on Indian land in EPA Region 7 (Iowa, Kansas, Missouri, Nebraska, and 9 Tribal Nations).

Date of Government Version: 04/01/2011 Date Data Arrived at EDR: 06/01/2011 Date Made Active in Reports: 06/14/2011

Number of Days to Update: 13

Source: EPA Region 7 Telephone: 913-551-7003 Last EDR Contact: 08/02/2011

Next Scheduled EDR Contact: 11/14/2011 Data Release Frequency: Varies

INDIAN UST R6: Underground Storage Tanks on Indian Land

The Indian Underground Storage Tank (UST) database provides information about underground storage tanks on Indian land in EPA Region 6 (Louisiana, Arkansas, Oklahoma, New Mexico, Texas and 65 Tribes).

Date of Government Version: 05/10/2011 Date Data Arrived at EDR: 05/11/2011 Date Made Active in Reports: 06/14/2011

Number of Days to Update: 34

Source: EPA Region 6 Telephone: 214-665-7591 Last EDR Contact: 08/01/2011

Next Scheduled EDR Contact: 11/14/2011 Data Release Frequency: Semi-Annually

INDIAN UST R5: Underground Storage Tanks on Indian Land

The Indian Underground Storage Tank (UST) database provides information about underground storage tanks on Indian land in EPA Region 5 (Michigan, Minnesota and Wisconsin and Tribal Nations).

Date of Government Version: 07/01/2011 Date Data Arrived at EDR: 08/26/2011 Date Made Active in Reports: 09/13/2011

Number of Days to Update: 18

Source: EPA Region 5 Telephone: 312-886-6136 Last EDR Contact: 08/01/2011

Next Scheduled EDR Contact: 11/14/2011

Data Release Frequency: Varies

INDIAN UST R4: Underground Storage Tanks on Indian Land

The Indian Underground Storage Tank (UST) database provides information about underground storage tanks on Indian land in EPA Region 4 (Alabama, Florida, Georgia, Kentucky, Mississippi, North Carolina, South Carolina, Tennessee and Tribal Nations)

Date of Government Version: 08/11/2011 Date Data Arrived at EDR: 08/12/2011 Date Made Active in Reports: 09/13/2011

Number of Days to Update: 32

Source: EPA Region 4 Telephone: 404-562-9424 Last EDR Contact: 08/01/2011

Next Scheduled EDR Contact: 11/14/2011 Data Release Frequency: Semi-Annually

INDIAN UST R1: Underground Storage Tanks on Indian Land

The Indian Underground Storage Tank (UST) database provides information about underground storage tanks on Indian land in EPA Region 1 (Connecticut, Maine, Massachusetts, New Hampshire, Rhode Island, Vermont and ten Tribal Nations).

Date of Government Version: 05/05/2011 Date Data Arrived at EDR: 08/08/2011 Date Made Active in Reports: 09/13/2011

Number of Days to Update: 36

Source: EPA, Region 1 Telephone: 617-918-1313 Last EDR Contact: 08/02/2011

Next Scheduled EDR Contact: 11/14/2011 Data Release Frequency: Varies

FEMA UST: Underground Storage Tank Listing

A listing of all FEMA owned underground storage tanks.

Date of Government Version: 01/01/2010 Date Data Arrived at EDR: 02/16/2010 Date Made Active in Reports: 04/12/2010

Number of Days to Update: 55

Source: FEMA

Telephone: 202-646-5797 Last EDR Contact: 07/18/2011

Next Scheduled EDR Contact: 10/31/2011 Data Release Frequency: Varies

State and tribal voluntary cleanup sites

INDIAN VCP R7: Voluntary Cleanup Priority Lisitng

A listing of voluntary cleanup priority sites located on Indian Land located in Region 7.

Date of Government Version: 03/20/2008 Date Data Arrived at EDR: 04/22/2008 Date Made Active in Reports: 05/19/2008

Number of Days to Update: 27

Source: EPA, Region 7 Telephone: 913-551-7365 Last EDR Contact: 04/20/2009

Next Scheduled EDR Contact: 07/20/2009 Data Release Frequency: Varies

VCP: Voluntary Cleanup Program Properties

Contains low threat level properties with either confirmed or unconfirmed releases and the project proponents have request that DTSC oversee investigation and/or cleanup activities and have agreed to provide coverage for DTSC's costs.

Date of Government Version: 08/09/2011 Date Data Arrived at EDR: 08/09/2011 Date Made Active in Reports: 09/09/2011

Number of Days to Update: 31

Source: Department of Toxic Substances Control

Telephone: 916-323-3400 Last EDR Contact: 09/15/2011

Next Scheduled EDR Contact: 11/21/2011 Data Release Frequency: Quarterly

INDIAN VCP R1: Voluntary Cleanup Priority Listing

A listing of voluntary cleanup priority sites located on Indian Land located in Region 1.

Date of Government Version: 05/05/2011 Date Data Arrived at EDR: 07/05/2011 Date Made Active in Reports: 09/13/2011

Number of Days to Update: 70

Source: EPA, Region 1 Telephone: 617-918-1102 Last EDR Contact: 10/04/2011

Next Scheduled EDR Contact: 01/16/2012 Data Release Frequency: Varies

### ADDITIONAL ENVIRONMENTAL RECORDS

#### Local Brownfield lists

US BROWNFIELDS: A Listing of Brownfields Sites

Included in the listing are brownfields properties addresses by Cooperative Agreement Recipients and brownfields properties addressed by Targeted Brownfields Assessments. Targeted Brownfields Assessments-EPA's Targeted Brownfields Assessments (TBA) program is designed to help states, tribes, and municipalities--especially those without EPA Brownfields Assessment Demonstration Pilots--minimize the uncertainties of contamination often associated with brownfields. Under the TBA program, EPA provides funding and/or technical assistance for environmental assessments at brownfields sites throughout the country. Targeted Brownfields Assessments supplement and work with other efforts under EPA's Brownfields Initiative to promote cleanup and redevelopment of brownfields. Cooperative Agreement Recipients-States, political subdivisions, territories, and Indian tribes become Brownfields Cleanup Revolving Loan Fund (BCRLF) cooperative agreement recipients when they enter into BCRLF cooperative agreements with the U.S. EPA selects BCRLF cooperative agreement recipients based on a proposal and application process. BCRLF cooperative agreement recipients must use EPA funds provided through BCRLF cooperative agreement for specified brownfields-related cleanup activities.

Date of Government Version: 06/27/2011 Date Data Arrived at EDR: 06/27/2011 Date Made Active in Reports: 09/13/2011

Number of Days to Update: 78

Source: Environmental Protection Agency

Telephone: 202-566-2777 Last EDR Contact: 09/28/2011

Next Scheduled EDR Contact: 01/09/2012 Data Release Frequency: Semi-Annually

### Local Lists of Landfill / Solid Waste Disposal Sites

ODI: Open Dump Inventory

An open dump is defined as a disposal facility that does not comply with one or more of the Part 257 or Part 258 Subtitle D Criteria.

Date of Government Version: 06/30/1985 Date Data Arrived at EDR: 08/09/2004 Date Made Active in Reports: 09/17/2004 Number of Days to Update: 39

Source: Environmental Protection Agency

Telephone: 800-424-9346 Last EDR Contact: 06/09/2004 Next Scheduled EDR Contact: N/A

Data Release Frequency: No Update Planned

DEBRIS REGION 9: Torres Martinez Reservation Illegal Dump Site Locations

A listing of illegal dump sites location on the Torres Martinez Indian Reservation located in eastern Riverside County and northern Imperial County, California.

Date of Government Version: 01/12/2009 Date Data Arrived at EDR: 05/07/2009 Date Made Active in Reports: 09/21/2009

Number of Days to Update: 137

Source: EPA, Region 9 Telephone: 415-947-4219 Last EDR Contact: 09/26/2011

Next Scheduled EDR Contact: 01/09/2012 Data Release Frequency: No Update Planned

### WMUDS/SWAT: Waste Management Unit Database

Waste Management Unit Database System. WMUDS is used by the State Water Resources Control Board staff and the Regional Water Quality Control Boards for program tracking and inventory of waste management units. WMUDS is composed of the following databases: Facility Information, Scheduled Inspections Information, Waste Management Unit Information, SWAT Program Information, SWAT Report Summary Information, SWAT Report Summary Data, Chapter 15 (formerly Subchapter 15) Information, Chapter 15 Monitoring Parameters, TPCA Program Information, RCRA Program Information, Closure Information, and Interested Parties Information.

Date of Government Version: 04/01/2000 Date Data Arrived at EDR: 04/10/2000 Date Made Active in Reports: 05/10/2000

Number of Days to Update: 30

Source: State Water Resources Control Board

Telephone: 916-227-4448 Last EDR Contact: 08/15/2011

Next Scheduled EDR Contact: 11/28/2011 Data Release Frequency: No Update Planned

SWRCY: Recycler Database

A listing of recycling facilities in California.

Date of Government Version: 06/01/2011 Date Data Arrived at EDR: 06/21/2011 Date Made Active in Reports: 07/15/2011

Number of Days to Update: 24

Source: Department of Conservation

Telephone: 916-323-3836 Last EDR Contact: 09/20/2011

Next Scheduled EDR Contact: 01/02/2012 Data Release Frequency: Quarterly

HAULERS: Registered Waste Tire Haulers Listing A listing of registered waste tire haulers.

Date of Government Version: 05/24/2011 Date Data Arrived at EDR: 05/24/2011 Date Made Active in Reports: 06/15/2011

Number of Days to Update: 22

Source: Integrated Waste Management Board

Telephone: 916-341-6422 Last EDR Contact: 09/06/2011

Next Scheduled EDR Contact: 12/05/2011 Data Release Frequency: Varies

INDIAN ODI: Report on the Status of Open Dumps on Indian Lands

Location of open dumps on Indian land.

Date of Government Version: 12/31/1998 Date Data Arrived at EDR: 12/03/2007 Date Made Active in Reports: 01/24/2008

Number of Days to Update: 52

Source: Environmental Protection Agency

Telephone: 703-308-8245 Last EDR Contact: 08/08/2011

Next Scheduled EDR Contact: 11/21/2011 Data Release Frequency: Varies

### Local Lists of Hazardous waste / Contaminated Sites

## US CDL: Clandestine Drug Labs

A listing of clandestine drug lab locations. The U.S. Department of Justice ("the Department") provides this web site as a public service. It contains addresses of some locations where law enforcement agencies reported they found chemicals or other items that indicated the presence of either clandestine drug laboratories or dumpsites. In most cases, the source of the entries is not the Department, and the Department has not verified the entry and does not guarantee its accuracy. Members of the public must verify the accuracy of all entries by, for example, contacting local law enforcement and local health departments.

Date of Government Version: 06/08/2011 Date Data Arrived at EDR: 09/16/2011 Date Made Active in Reports: 09/29/2011

Number of Days to Update: 13

Source: Drug Enforcement Administration

Telephone: 202-307-1000 Last EDR Contact: 09/07/2011

Next Scheduled EDR Contact: 12/19/2011 Data Release Frequency: Quarterly

### HIST CAL-SITES: Calsites Database

The Calsites database contains potential or confirmed hazardous substance release properties. In 1996, California EPA reevaluated and significantly reduced the number of sites in the Calsites database. No longer updated by the state agency. It has been replaced by ENVIROSTOR.

Date of Government Version: 08/08/2005 Date Data Arrived at EDR: 08/03/2006 Date Made Active in Reports: 08/24/2006

Number of Days to Update: 21

Source: Department of Toxic Substance Control

Telephone: 916-323-3400 Last EDR Contact: 02/23/2009

Next Scheduled EDR Contact: 05/25/2009
Data Release Frequency: No Update Planned

SCH: School Property Evaluation Program

This category contains proposed and existing school sites that are being evaluated by DTSC for possible hazardous materials contamination. In some cases, these properties may be listed in the CalSites category depending on the level of threat to public health and safety or the environment they pose.

Date of Government Version: 08/09/2011 Date Data Arrived at EDR: 08/09/2011 Date Made Active in Reports: 09/09/2011

Number of Days to Update: 31

Source: Department of Toxic Substances Control

Telephone: 916-323-3400 Last EDR Contact: 09/15/2011

Next Scheduled EDR Contact: 11/21/2011 Data Release Frequency: Quarterly

TOXIC PITS: Toxic Pits Cleanup Act Sites

Toxic PITS Cleanup Act Sites. TOXIC PITS identifies sites suspected of containing hazardous substances where cleanup

has not yet been completed.

Date of Government Version: 07/01/1995 Date Data Arrived at EDR: 08/30/1995 Date Made Active in Reports: 09/26/1995

Number of Days to Update: 27

Source: State Water Resources Control Board

Telephone: 916-227-4364 Last EDR Contact: 01/26/2009

Next Scheduled EDR Contact: 04/27/2009 Data Release Frequency: No Update Planned

CDL: Clandestine Drug Labs

A listing of drug lab locations. Listing of a location in this database does not indicate that any illegal drug lab materials were or were not present there, and does not constitute a determination that the location either requires or does not require additional cleanup work.

Date of Government Version: 06/30/2011 Date Data Arrived at EDR: 08/11/2011 Date Made Active in Reports: 09/09/2011

Number of Days to Update: 29

Source: Department of Toxic Substances Control

Telephone: 916-255-6504 Last EDR Contact: 10/03/2011

Next Scheduled EDR Contact: 01/16/2012 Data Release Frequency: Varies

US HIST CDL: National Clandestine Laboratory Register

A listing of clandestine drug lab locations. The U.S. Department of Justice ("the Department") provides this web site as a public service. It contains addresses of some locations where law enforcement agencies reported they found chemicals or other items that indicated the presence of either clandestine drug laboratories or dumpsites. In most cases, the source of the entries is not the Department, and the Department has not verified the entry and does not guarantee its accuracy. Members of the public must verify the accuracy of all entries by, for example, contacting local law enforcement and local health departments.

Date of Government Version: 09/01/2007 Date Data Arrived at EDR: 11/19/2008 Date Made Active in Reports: 03/30/2009

Number of Days to Update: 131

Source: Drug Enforcement Administration

Telephone: 202-307-1000 Last EDR Contact: 03/23/2009

Next Scheduled EDR Contact: 06/22/2009

Data Release Frequency: No Update Planned

## Local Lists of Registered Storage Tanks

CA FID UST: Facility Inventory Database

The Facility Inventory Database (FID) contains a historical listing of active and inactive underground storage tank locations from the State Water Resource Control Board. Refer to local/county source for current data.

Date of Government Version: 10/31/1994 Date Data Arrived at EDR: 09/05/1995 Date Made Active in Reports: 09/29/1995

Number of Days to Update: 24

Source: California Environmental Protection Agency

Telephone: 916-341-5851 Last EDR Contact: 12/28/1998 Next Scheduled EDR Contact: N/A

Data Release Frequency: No Update Planned

UST MENDOCINO: Mendocino County UST Database

A listing of underground storage tank locations in Mendocino County.

Date of Government Version: 09/23/2009 Date Data Arrived at EDR: 09/23/2009 Date Made Active in Reports: 10/01/2009

Number of Days to Update: 8

Source: Department of Public Health

Telephone: 707-463-4466 Last EDR Contact: 09/06/2011

Next Scheduled EDR Contact: 12/19/2011 Data Release Frequency: Annually

HIST UST: Hazardous Substance Storage Container Database

The Hazardous Substance Storage Container Database is a historical listing of UST sites. Refer to local/county source for current data.

Date of Government Version: 10/15/1990 Date Data Arrived at EDR: 01/25/1991 Date Made Active in Reports: 02/12/1991

Number of Days to Update: 18

Source: State Water Resources Control Board

Telephone: 916-341-5851 Last EDR Contact: 07/26/2001 Next Scheduled EDR Contact: N/A

Data Release Frequency: No Update Planned

SWEEPS UST: SWEEPS UST Listing

Statewide Environmental Evaluation and Planning System. This underground storage tank listing was updated and maintained by a company contacted by the SWRCB in the early 1990's. The listing is no longer updated or maintained.

The local agency is the contact for more information on a site on the SWEEPS list.

Date of Government Version: 06/01/1994 Date Data Arrived at EDR: 07/07/2005 Date Made Active in Reports: 08/11/2005

Number of Days to Update: 35

Source: State Water Resources Control Board

Telephone: N/A

Last EDR Contact: 06/03/2005 Next Scheduled EDR Contact: N/A

Data Release Frequency: No Update Planned

### Local Land Records

LIENS 2: CERCLA Lien Information

A Federal CERCLA ('Superfund') lien can exist by operation of law at any site or property at which EPA has spent Superfund monies. These monies are spent to investigate and address releases and threatened releases of contamination. CERCLIS provides information as to the identity of these sites and properties.

Date of Government Version: 09/09/2011 Date Data Arrived at EDR: 09/16/2011 Date Made Active in Reports: 09/29/2011

Number of Days to Update: 13

Source: Environmental Protection Agency

Telephone: 202-564-6023 Last EDR Contact: 08/12/2011

Next Scheduled EDR Contact: 11/14/2011 Data Release Frequency: Varies

LUCIS: Land Use Control Information System

LUCIS contains records of land use control information pertaining to the former Navy Base Realignment and Closure properties.

Date of Government Version: 12/09/2005 Date Data Arrived at EDR: 12/11/2006 Date Made Active in Reports: 01/11/2007

Number of Days to Update: 31

Source: Department of the Navy Telephone: 843-820-7326 Last EDR Contact: 07/11/2011

Next Scheduled EDR Contact: 09/05/2011 Data Release Frequency: Varies

LIENS: Environmental Liens Listing

A listing of property locations with environmental liens for California where DTSC is a lien holder.

Date of Government Version: 06/28/2011 Date Data Arrived at EDR: 06/29/2011 Date Made Active in Reports: 07/08/2011

Number of Days to Update: 9

Source: Department of Toxic Substances Control

Telephone: 916-323-3400 Last EDR Contact: 09/12/2011

Next Scheduled EDR Contact: 12/26/2011 Data Release Frequency: Varies

### DEED: Deed Restriction Listing

Site Mitigation and Brownfields Reuse Program Facility Sites with Deed Restrictions & Hazardous Waste Management Program Facility Sites with Deed / Land Use Restriction. The DTSC Site Mitigation and Brownfields Reuse Program (SMBRP) list includes sites cleaned up under the program's oversight and generally does not include current or former hazardous waste facilities that required a hazardous waste facility permit. The list represents deed restrictions that are active. Some sites have multiple deed restrictions. The DTSC Hazardous Waste Management Program (HWMP) has developed a list of current or former hazardous waste facilities that have a recorded land use restriction at the local county recorder's office. The land use restrictions on this list were required by the DTSC HWMP as a result of the presence of hazardous substances that remain on site after the facility (or part of the facility) has been closed or cleaned up. The types of land use restriction include deed notice, deed restriction, or a land use restriction that binds current and future owners.

Date of Government Version: 09/12/2011 Date Data Arrived at EDR: 09/13/2011 Date Made Active in Reports: 10/07/2011

Number of Days to Update: 24

Source: Department of Toxic Substances Control

Telephone: 916-323-3400 Last EDR Contact: 09/13/2011

Next Scheduled EDR Contact: 12/26/2011 Data Release Frequency: Semi-Annually

## Records of Emergency Release Reports

### HMIRS: Hazardous Materials Information Reporting System

Hazardous Materials Incident Report System. HMIRS contains hazardous material spill incidents reported to DOT.

Date of Government Version: 07/05/2011 Date Data Arrived at EDR: 07/05/2011 Date Made Active in Reports: 09/30/2011

Number of Days to Update: 87

Source: U.S. Department of Transportation

Telephone: 202-366-4555 Last EDR Contact: 10/04/2011

Next Scheduled EDR Contact: 01/16/2012 Data Release Frequency: Annually

### CHMIRS: California Hazardous Material Incident Report System

California Hazardous Material Incident Reporting System. CHMIRS contains information on reported hazardous material incidents (accidental releases or spills).

Date of Government Version: 12/31/2010 Date Data Arrived at EDR: 05/03/2011 Date Made Active in Reports: 06/15/2011

Number of Days to Update: 43

Source: Office of Emergency Services Telephone: 916-845-8400

Last EDR Contact: 08/01/2011

Next Scheduled EDR Contact: 11/14/2011 Data Release Frequency: Varies

### LDS: Land Disposal Sites Listing

The Land Disposal program regulates of waste discharge to land for treatment, storage and disposal in waste management units.

Date of Government Version: 08/09/2011 Date Data Arrived at EDR: 08/11/2011 Date Made Active in Reports: 09/12/2011

Number of Days to Update: 32

Source: State Water Quality Control Board

Telephone: 866-480-1028 Last EDR Contact: 09/20/2011

Next Scheduled EDR Contact: 01/02/2012 Data Release Frequency: Quarterly

### MCS: Military Cleanup Sites Listing

The State Water Resources Control Board and nine Regional Water Quality Control Boards partner with the Department of Defense (DoD) through the Defense and State Memorandum of Agreement (DSMOA) to oversee the investigation and remediation of water quality issues at military facilities.

Date of Government Version: 08/09/2011 Date Data Arrived at EDR: 08/11/2011 Date Made Active in Reports: 09/12/2011

Number of Days to Update: 32

Source: State Water Resources Control Board

Telephone: 866-480-1028 Last EDR Contact: 09/20/2011

Next Scheduled EDR Contact: 01/02/2012 Data Release Frequency: Quarterly

### Other Ascertainable Records

RCRA-NonGen: RCRA - Non Generators

RCRAInfo is EPA's comprehensive information system, providing access to data supporting the Resource Conservation and Recovery Act (RCRA) of 1976 and the Hazardous and Solid Waste Amendments (HSWA) of 1984. The database includes selective information on sites which generate, transport, store, treat and/or dispose of hazardous waste as defined by the Resource Conservation and Recovery Act (RCRA). Non-Generators do not presently generate hazardous waste.

Date of Government Version: 06/15/2011 Date Data Arrived at EDR: 07/07/2011 Date Made Active in Reports: 08/08/2011

Number of Days to Update: 32

Source: Environmental Protection Agency

Telephone: (415) 495-8895 Last EDR Contact: 10/05/2011

Next Scheduled EDR Contact: 01/16/2012 Data Release Frequency: Varies

DOT OPS: Incident and Accident Data

Department of Transporation, Office of Pipeline Safety Incident and Accident data.

Date of Government Version: 01/12/2011 Date Data Arrived at EDR: 02/11/2011 Date Made Active in Reports: 05/02/2011

Number of Days to Update: 80

Source: Department of Transporation, Office of Pipeline Safety

Telephone: 202-366-4595 Last EDR Contact: 08/09/2011

Next Scheduled EDR Contact: 11/21/2011 Data Release Frequency: Varies

DOD: Department of Defense Sites

This data set consists of federally owned or administered lands, administered by the Department of Defense, that have any area equal to or greater than 640 acres of the United States, Puerto Rico, and the U.S. Virgin Islands.

Date of Government Version: 12/31/2005 Date Data Arrived at EDR: 11/10/2006 Date Made Active in Reports: 01/11/2007

Number of Days to Update: 62

Source: USGS Telephone: 888-275-8747 Last EDR Contact: 07/22/2011

Next Scheduled EDR Contact: 10/31/2011 Data Release Frequency: Semi-Annually

FUDS: Formerly Used Defense Sites

The listing includes locations of Formerly Used Defense Sites properties where the US Army Corps of Engineers is actively working or will take necessary cleanup actions.

Date of Government Version: 12/31/2009 Date Data Arrived at EDR: 08/12/2010 Date Made Active in Reports: 12/02/2010

Number of Days to Update: 112

Source: U.S. Army Corps of Engineers

Telephone: 202-528-4285 Last EDR Contact: 09/12/2011

Next Scheduled EDR Contact: 12/26/2011 Data Release Frequency: Varies

CONSENT: Superfund (CERCLA) Consent Decrees

Major legal settlements that establish responsibility and standards for cleanup at NPL (Superfund) sites. Released periodically by United States District Courts after settlement by parties to litigation matters.

Date of Government Version: 06/01/2011 Date Data Arrived at EDR: 08/19/2011 Date Made Active in Reports: 09/29/2011

Number of Days to Update: 41

Source: Department of Justice, Consent Decree Library

Telephone: Varies

Last EDR Contact: 10/03/2011

Next Scheduled EDR Contact: 01/16/2012 Data Release Frequency: Varies

ROD: Records Of Decision

Record of Decision. ROD documents mandate a permanent remedy at an NPL (Superfund) site containing technical and health information to aid in the cleanup.

Date of Government Version: 07/31/2011 Date Data Arrived at EDR: 09/14/2011 Date Made Active in Reports: 09/29/2011

Number of Days to Update: 15

Source: EPA

Telephone: 703-416-0223 Last EDR Contact: 09/14/2011

Next Scheduled EDR Contact: 12/26/2011 Data Release Frequency: Annually

UMTRA: Uranium Mill Tailings Sites

Uranium ore was mined by private companies for federal government use in national defense programs. When the mills shut down, large piles of the sand-like material (mill tailings) remain after uranium has been extracted from the ore. Levels of human exposure to radioactive materials from the piles are low; however, in some cases tailings were used as construction materials before the potential health hazards of the tailings were recognized.

Date of Government Version: 09/14/2010 Date Data Arrived at EDR: 10/21/2010 Date Made Active in Reports: 01/28/2011

Number of Days to Update: 99

Source: Department of Energy Telephone: 505-845-0011 Last EDR Contact: 08/31/2011

Next Scheduled EDR Contact: 12/12/2011 Data Release Frequency: Varies

MINES: Mines Master Index File

Contains all mine identification numbers issued for mines active or opened since 1971. The data also includes violation information.

Date of Government Version: 08/18/2011 Date Data Arrived at EDR: 09/08/2011 Date Made Active in Reports: 09/29/2011

Number of Days to Update: 21

Source: Department of Labor, Mine Safety and Health Administration

Telephone: 303-231-5959 Last EDR Contact: 09/08/2011

Next Scheduled EDR Contact: 12/19/2011 Data Release Frequency: Semi-Annually

TRIS: Toxic Chemical Release Inventory System

Toxic Release Inventory System. TRIS identifies facilities which release toxic chemicals to the air, water and land in reportable quantities under SARA Title III Section 313.

Date of Government Version: 12/31/2009 Date Data Arrived at EDR: 12/17/2010 Date Made Active in Reports: 03/21/2011

Number of Days to Update: 94

Source: EPA

Telephone: 202-566-0250 Last EDR Contact: 09/01/2011

Next Scheduled EDR Contact: 12/12/2011 Data Release Frequency: Annually

TSCA: Toxic Substances Control Act

Toxic Substances Control Act. TSCA identifies manufacturers and importers of chemical substances included on the TSCA Chemical Substance Inventory list. It includes data on the production volume of these substances by plant site

Date of Government Version: 12/31/2006 Date Data Arrived at EDR: 09/29/2010 Date Made Active in Reports: 12/02/2010

Number of Days to Update: 64

Source: EPA

Telephone: 202-260-5521 Last EDR Contact: 09/27/2011

Next Scheduled EDR Contact: 01/09/2012 Data Release Frequency: Every 4 Years

FTTS: FIFRA/ TSCA Tracking System - FIFRA (Federal Insecticide, Fungicide, & Rodenticide Act)/TSCA (Toxic Substances Control Act) FTTS tracks administrative cases and pesticide enforcement actions and compliance activities related to FIFRA,

TSCA and EPCRA (Emergency Planning and Community Right-to-Know Act). To maintain currency, EDR contacts the Agency on a quarterly basis.

Date of Government Version: 04/09/2009 Date Data Arrived at EDR: 04/16/2009 Date Made Active in Reports: 05/11/2009

Number of Days to Update: 25

Source: EPA/Office of Prevention, Pesticides and Toxic Substances

Telephone: 202-566-1667 Last EDR Contact: 08/31/2011

Next Scheduled EDR Contact: 12/12/2011 Data Release Frequency: Quarterly

FTTS INSP: FIFRA/ TSCA Tracking System - FIFRA (Federal Insecticide, Fungicide, & Rodenticide Act)/TSCA (Toxic Substances Control Act) A listing of FIFRA/TSCA Tracking System (FTTS) inspections and enforcements.

Date of Government Version: 04/09/2009 Date Data Arrived at EDR: 04/16/2009 Date Made Active in Reports: 05/11/2009

Number of Days to Update: 25

Source: EPA Telephone: 202-566-1667 Last EDR Contact: 08/31/2011

Next Scheduled EDR Contact: 12/12/2011 Data Release Frequency: Quarterly

### HIST FTTS: FIFRA/TSCA Tracking System Administrative Case Listing

A complete administrative case listing from the FIFRA/TSCA Tracking System (FTTS) for all ten EPA regions. The information was obtained from the National Compliance Database (NCDB). NCDB supports the implementation of FIFRA (Federal Insecticide, Fungicide, and Rodenticide Act) and TSCA (Toxic Substances Control Act). Some EPA regions are now closing out records. Because of that, and the fact that some EPA regions are not providing EPA Headquarters with updated records, it was decided to create a HIST FTTS database. It included records that may not be included in the newer FTTS database updates. This database is no longer updated.

Date of Government Version: 10/19/2006 Date Data Arrived at EDR: 03/01/2007 Date Made Active in Reports: 04/10/2007

Number of Days to Update: 40

Source: Environmental Protection Agency

Telephone: 202-564-2501 Last EDR Contact: 12/17/2007

Next Scheduled EDR Contact: 03/17/2008 Data Release Frequency: No Update Planned

## HIST FTTS INSP: FIFRA/TSCA Tracking System Inspection & Enforcement Case Listing

A complete inspection and enforcement case listing from the FIFRA/TSCA Tracking System (FTTS) for all ten EPA regions. The information was obtained from the National Compliance Database (NCDB). NCDB supports the implementation of FIFRA (Federal Insecticide, Fungicide, and Rodenticide Act) and TSCA (Toxic Substances Control Act). Some EPA regions are now closing out records. Because of that, and the fact that some EPA regions are not providing EPA Headquarters with updated records, it was decided to create a HIST FTTS database. It included records that may not be included in the newer FTTS database updates. This database is no longer updated.

Date of Government Version: 10/19/2006 Date Data Arrived at EDR: 03/01/2007 Date Made Active in Reports: 04/10/2007

Number of Days to Update: 40

Source: Environmental Protection Agency

Telephone: 202-564-2501 Last EDR Contact: 12/17/2008

Next Scheduled EDR Contact: 03/17/2008 Data Release Frequency: No Update Planned

### SSTS: Section 7 Tracking Systems

Section 7 of the Federal Insecticide, Fungicide and Rodenticide Act, as amended (92 Stat. 829) requires all registered pesticide-producing establishments to submit a report to the Environmental Protection Agency by March 1st each year. Each establishment must report the types and amounts of pesticides, active ingredients and devices being produced, and those having been produced and sold or distributed in the past year.

Date of Government Version: 12/31/2009 Date Data Arrived at EDR: 12/10/2010 Date Made Active in Reports: 02/25/2011

Number of Days to Update: 77

Source: EPA

Telephone: 202-564-4203 Last EDR Contact: 08/18/2011

Next Scheduled EDR Contact: 11/14/2011 Data Release Frequency: Annually

## ICIS: Integrated Compliance Information System

The Integrated Compliance Information System (ICIS) supports the information needs of the national enforcement and compliance program as well as the unique needs of the National Pollutant Discharge Elimination System (NPDES) program.

Date of Government Version: 01/07/2011 Date Data Arrived at EDR: 01/21/2011 Date Made Active in Reports: 03/21/2011

Number of Days to Update: 59

Source: Environmental Protection Agency

Telephone: 202-564-5088 Last EDR Contact: 09/26/2011

Next Scheduled EDR Contact: 01/09/2012 Data Release Frequency: Quarterly

## PADS: PCB Activity Database System

PCB Activity Database. PADS Identifies generators, transporters, commercial storers and/or brokers and disposers of PCB's who are required to notify the EPA of such activities.

Date of Government Version: 11/01/2010 Date Data Arrived at EDR: 11/10/2010 Date Made Active in Reports: 02/16/2011

Number of Days to Update: 98

Source: EPA

Telephone: 202-566-0500 Last EDR Contact: 07/22/2011

Next Scheduled EDR Contact: 10/31/2011 Data Release Frequency: Annually

### MLTS: Material Licensing Tracking System

MLTS is maintained by the Nuclear Regulatory Commission and contains a list of approximately 8,100 sites which possess or use radioactive materials and which are subject to NRC licensing requirements. To maintain currency, EDR contacts the Agency on a quarterly basis.

Date of Government Version: 06/21/2011 Date Data Arrived at EDR: 07/15/2011 Date Made Active in Reports: 09/13/2011

Number of Days to Update: 60

Source: Nuclear Regulatory Commission

Telephone: 301-415-7169 Last EDR Contact: 09/12/2011

Next Scheduled EDR Contact: 12/26/2011 Data Release Frequency: Quarterly

#### RADINFO: Radiation Information Database

The Radiation Information Database (RADINFO) contains information about facilities that are regulated by U.S. Environmental Protection Agency (EPA) regulations for radiation and radioactivity.

Date of Government Version: 01/11/2011 Date Data Arrived at EDR: 01/13/2011 Date Made Active in Reports: 02/16/2011

Number of Days to Update: 34

Telephone: 202-343-9775

Last EDR Contact: 07/12/2011

Next Scheduled EDR Contact: 10/24/2011 Data Release Frequency: Quarterly

Source: Environmental Protection Agency

### FINDS: Facility Index System/Facility Registry System

Facility Index System. FINDS contains both facility information and 'pointers' to other sources that contain more detail. EDR includes the following FINDS databases in this report: PCS (Permit Compliance System), AIRS (Aerometric Information Retrieval System), DOCKET (Enforcement Docket used to manage and track information on civil judicial enforcement cases for all environmental statutes), FURS (Federal Underground Injection Control), C-DOCKET (Criminal Docket System used to track criminal enforcement actions for all environmental statutes), FFIS (Federal Facilities Information System), STATE (State Environmental Laws and Statutes), and PADS (PCB Activity Data System).

Date of Government Version: 04/14/2010 Date Data Arrived at EDR: 04/16/2010 Date Made Active in Reports: 05/27/2010

Number of Days to Update: 41

Source: EPA

Telephone: (415) 947-8000 Last EDR Contact: 09/13/2011

Next Scheduled EDR Contact: 12/26/2011 Data Release Frequency: Quarterly

### RAATS: RCRA Administrative Action Tracking System

RCRA Administration Action Tracking System. RAATS contains records based on enforcement actions issued under RCRA pertaining to major violators and includes administrative and civil actions brought by the EPA. For administration actions after September 30, 1995, data entry in the RAATS database was discontinued. EPA will retain a copy of the database for historical records. It was necessary to terminate RAATS because a decrease in agency resources made it impossible to continue to update the information contained in the database.

Date of Government Version: 04/17/1995 Date Data Arrived at EDR: 07/03/1995 Date Made Active in Reports: 08/07/1995

Number of Days to Update: 35

Source: EPA

Telephone: 202-564-4104 Last EDR Contact: 06/02/2008

Next Scheduled EDR Contact: 09/01/2008 Data Release Frequency: No Update Planned

### BRS: Biennial Reporting System

The Biennial Reporting System is a national system administered by the EPA that collects data on the generation and management of hazardous waste. BRS captures detailed data from two groups: Large Quantity Generators (LQG) and Treatment, Storage, and Disposal Facilities.

Date of Government Version: 12/31/2009 Date Data Arrived at EDR: 03/01/2011 Date Made Active in Reports: 05/02/2011

Number of Days to Update: 62

Source: EPA/NTIS Telephone: 800-424-9346 Last EDR Contact: 09/01/2011

Next Scheduled EDR Contact: 12/12/2011 Data Release Frequency: Biennially

CA BOND EXP. PLAN: Bond Expenditure Plan

Department of Health Services developed a site-specific expenditure plan as the basis for an appropriation of

Hazardous Substance Cleanup Bond Act funds. It is not updated.

Date of Government Version: 01/01/1989 Date Data Arrived at EDR: 07/27/1994 Date Made Active in Reports: 08/02/1994

Number of Days to Update: 6

Source: Department of Health Services

Telephone: 916-255-2118 Last EDR Contact: 05/31/1994 Next Scheduled EDR Contact: N/A

Data Release Frequency: No Update Planned

WDS: Waste Discharge System

Sites which have been issued waste discharge requirements.

Date of Government Version: 06/19/2007 Date Data Arrived at EDR: 06/20/2007 Date Made Active in Reports: 06/29/2007

Number of Days to Update: 9

Source: State Water Resources Control Board

Telephone: 916-341-5227 Last EDR Contact: 08/31/2011

Next Scheduled EDR Contact: 12/12/2011 Data Release Frequency: Quarterly

NPDES: NPDES Permits Listing

A listing of NPDES permits, including stormwater.

Date of Government Version: 08/23/2011 Date Data Arrived at EDR: 08/24/2011 Date Made Active in Reports: 10/03/2011

Number of Days to Update: 40

Source: State Water Resources Control Board

Telephone: 916-445-9379 Last EDR Contact: 08/24/2011

Next Scheduled EDR Contact: 12/05/2011 Data Release Frequency: Quarterly

CORTESE: "Cortese" Hazardous Waste & Substances Sites List

The sites for the list are designated by the State Water Resource Control Board (LUST), the Integrated Waste Board (SWF/LS), and the Department of Toxic Substances Control (Cal-Sites). This listing is no longer updated by the state agency.

Date of Government Version: 07/01/2011 Date Data Arrived at EDR: 07/01/2011 Date Made Active in Reports: 07/15/2011

Number of Days to Update: 14

Source: CAL EPA/Office of Emergency Information

Telephone: 916-323-3400 Last EDR Contact: 10/04/2011

Next Scheduled EDR Contact: 01/16/2012 Data Release Frequency: Quarterly

HIST CORTESE: Hazardous Waste & Substance Site List

The sites for the list are designated by the State Water Resource Control Board [LUST], the Integrated Waste Board [SWF/LS], and the Department of Toxic Substances Control [CALSITES].

Date of Government Version: 04/01/2001
Date Data Arrived at EDR: 01/22/2009
Date Made Active in Reports: 04/08/2009

Number of Days to Update: 76

Source: Department of Toxic Substances Control

Telephone: 916-323-3400 Last EDR Contact: 01/22/2009 Next Scheduled EDR Contact: N/A

Data Release Frequency: No Update Planned

NOTIFY 65: Proposition 65 Records

Listings of all Proposition 65 incidents reported to counties by the State Water Resources Control Board and the Regional Water Quality Control Board. This database is no longer updated by the reporting agency.

Date of Government Version: 10/21/1993 Date Data Arrived at EDR: 11/01/1993 Date Made Active in Reports: 11/19/1993

Number of Days to Update: 18

Source: State Water Resources Control Board

Telephone: 916-445-3846 Last EDR Contact: 09/26/2011

Next Scheduled EDR Contact: 01/09/2012
Data Release Frequency: No Update Planned

**DRYCLEANERS: Cleaner Facilities** 

A list of drycleaner related facilities that have EPA ID numbers. These are facilities with certain SIC codes: power laundries, family and commercial; garment pressing and cleaner's agents; linen supply; coin-operated laundries and cleaning; drycleaning plants, except rugs; carpet and upholster cleaning; industrial launderers; laundry and garment services.

Date of Government Version: 06/28/2011 Date Data Arrived at EDR: 07/21/2011 Date Made Active in Reports: 08/11/2011

Number of Days to Update: 21

Source: Department of Toxic Substance Control

Telephone: 916-327-4498 Last EDR Contact: 09/12/2011

Next Scheduled EDR Contact: 12/26/2011 Data Release Frequency: Annually

WIP: Well Investigation Program Case List

Well Investigation Program case in the San Gabriel and San Fernando Valley area.

Date of Government Version: 07/03/2009 Date Data Arrived at EDR: 07/21/2009 Date Made Active in Reports: 08/03/2009

Number of Days to Update: 13

Source: Los Angeles Water Quality Control Board

Telephone: 213-576-6726 Last EDR Contact: 10/03/2011

Next Scheduled EDR Contact: 01/16/2012 Data Release Frequency: Varies

**ENF: Enforcement Action Listing** 

A listing of Water Board Enforcement Actions. Formal is everything except Oral/Verbal Communication, Notice of Violation, Expedited Payment Letter, and Staff Enforcement Letter.

Date of Government Version: 08/15/2011 Date Data Arrived at EDR: 08/23/2011 Date Made Active in Reports: 10/03/2011

Number of Days to Update: 41

Source: State Water Resoruces Control Board

Telephone: 916-445-9379 Last EDR Contact: 08/01/2011

Next Scheduled EDR Contact: 11/14/2011 Data Release Frequency: Varies

HAZNET: Facility and Manifest Data

Facility and Manifest Data. The data is extracted from the copies of hazardous waste manifests received each year by the DTSC. The annual volume of manifests is typically 700,000 - 1,000,000 annually, representing approximately 350,000 - 500,000 shipments. Data are from the manifests submitted without correction, and therefore many contain some invalid values for data elements such as generator ID, TSD ID, waste category, and disposal method.

Date of Government Version: 12/31/2010 Date Data Arrived at EDR: 07/19/2011 Date Made Active in Reports: 08/16/2011

Number of Days to Update: 28

Source: California Environmental Protection Agency

Telephone: 916-255-1136 Last EDR Contact: 07/19/2011

Next Scheduled EDR Contact: 10/31/2011 Data Release Frequency: Annually

EMI: Emissions Inventory Data

Toxics and criteria pollutant emissions data collected by the ARB and local air pollution agencies.

Date of Government Version: 12/31/2008 Date Data Arrived at EDR: 09/29/2010 Date Made Active in Reports: 10/18/2010

Number of Days to Update: 19

Source: California Air Resources Board

Telephone: 916-322-2990 Last EDR Contact: 09/30/2011

Next Scheduled EDR Contact: 01/09/2012 Data Release Frequency: Varies

INDIAN RESERV: Indian Reservations

This map layer portrays Indian administered lands of the United States that have any area equal to or greater than 640 acres.

Date of Government Version: 12/31/2005 Date Data Arrived at EDR: 12/08/2006 Date Made Active in Reports: 01/11/2007

Number of Days to Update: 34

Source: USGS

Telephone: 202-208-3710 Last EDR Contact: 07/22/2011

Next Scheduled EDR Contact: 10/31/2011 Data Release Frequency: Semi-Annually

SCRD DRYCLEANERS: State Coalition for Remediation of Drycleaners Listing

The State Coalition for Remediation of Drycleaners was established in 1998, with support from the U.S. EPA Office of Superfund Remediation and Technology Innovation. It is comprised of representatives of states with established drycleaner remediation programs. Currently the member states are Alabama, Connecticut, Florida, Illinois, Kansas, Minnesota, Missouri, North Carolina, Oregon, South Carolina, Tennessee, Texas, and Wisconsin.

Date of Government Version: 03/07/2011 Date Data Arrived at EDR: 03/09/2011 Date Made Active in Reports: 05/02/2011

Number of Days to Update: 54

Source: Environmental Protection Agency

Telephone: 615-532-8599 Last EDR Contact: 07/15/2011

Next Scheduled EDR Contact: 11/07/2011 Data Release Frequency: Varies

PROC: Certified Processors Database A listing of certified processors.

> Date of Government Version: 06/01/2011 Date Data Arrived at EDR: 06/21/2011 Date Made Active in Reports: 07/15/2011

Number of Days to Update: 24

Source: Department of Conservation

Telephone: 916-323-3836 Last EDR Contact: 09/20/2011

Next Scheduled EDR Contact: 01/02/2012 Data Release Frequency: Quarterly

MWMP: Medical Waste Management Program Listing

The Medical Waste Management Program (MWMP) ensures the proper handling and disposal of medical waste by permitting and inspecting medical waste Offsite Treatment Facilities (PDF) and Transfer Stations (PDF) throughout the state. MWMP also oversees all Medical Waste Transporters.

Date of Government Version: 06/09/2011 Date Data Arrived at EDR: 06/16/2011 Date Made Active in Reports: 07/15/2011

Number of Days to Update: 29

Source: Department of Public Health

Telephone: 916-558-1784 Last EDR Contact: 09/12/2011

Next Scheduled EDR Contact: 12/26/2011 Data Release Frequency: Varies

COAL ASH DOE: Sleam-Electric Plan Operation Data

A listing of power plants that store ash in surface ponds.

Date of Government Version: 12/31/2005 Date Data Arrived at EDR: 08/07/2009 Date Made Active in Reports: 10/22/2009

Number of Days to Update: 76

Source: Department of Energy Telephone: 202-586-8719 Last EDR Contact: 07/18/2011

Next Scheduled EDR Contact: 10/31/2011 Data Release Frequency: Varies

COAL ASH EPA: Coal Combustion Residues Surface Impoundments List

A listing of coal combustion residues surface impoundments with high hazard potential ratings.

Date of Government Version: 08/17/2010 Date Data Arrived at EDR: 01/03/2011 Date Made Active in Reports: 03/21/2011

Number of Days to Update: 77

Source: Environmental Protection Agency

Telephone: N/A

Last EDR Contact: 09/16/2011

Next Scheduled EDR Contact: 12/26/2011 Data Release Frequency: Varies

HWT: Registered Hazardous Waste Transporter Database

A listing of hazardous waste transporters. In California, unless specifically exempted, it is unlawful for any person to transport hazardous wastes unless the person holds a valid registration issued by DTSC. A hazardous waste transporter registration is valid for one year and is assigned a unique registration number.

Date of Government Version: 07/18/2011 Date Data Arrived at EDR: 07/19/2011 Date Made Active in Reports: 08/11/2011

Number of Days to Update: 23

Source: Department of Toxic Substances Control

Telephone: 916-440-7145 Last EDR Contact: 07/19/2011

Next Scheduled EDR Contact: 10/31/2011 Data Release Frequency: Quarterly

HWP: EnviroStor Permitted Facilities Listing

Detailed information on permitted hazardous waste facilities and corrective action ("cleanups") tracked in EnviroStor.

Date of Government Version: 08/09/2010 Date Data Arrived at EDR: 08/11/2010 Date Made Active in Reports: 08/20/2010

Number of Days to Update: 9

Source: Department of Toxic Substances Control

Telephone: 916-323-3400 Last EDR Contact: 09/01/2011

Next Scheduled EDR Contact: 12/12/2011 Data Release Frequency: Quarterly

FINANCIAL ASSURANCE 2: Financial Assurance Information Listing

A listing of financial assurance information for solid waste facilities. Financial assurance is intended to ensure that resources are available to pay for the cost of closure, post-closure care, and corrective measures if the owner or operator of a regulated facility is unable or unwilling to pay.

Date of Government Version: 03/15/2011 Date Data Arrived at EDR: 03/16/2011 Date Made Active in Reports: 04/26/2011

Number of Days to Update: 41

Source: California Integrated Waste Management Board

Telephone: 916-341-6066 Last EDR Contact: 09/14/2011

Next Scheduled EDR Contact: 12/05/2011 Data Release Frequency: Varies

FINANCIAL ASSURANCE 1: Financial Assurance Information Listing

Financial Assurance information

Date of Government Version: 03/01/2007 Date Data Arrived at EDR: 06/01/2007 Date Made Active in Reports: 06/29/2007

Number of Days to Update: 28

Source: Department of Toxic Substances Control

Telephone: 916-255-3628 Last EDR Contact: 08/05/2011

Next Scheduled EDR Contact: 11/14/2011

Data Release Frequency: Varies

FEDLAND: Federal and Indian Lands

Federally and Indian administrated lands of the United States. Lands included are administrated by: Army Corps of Engineers, Bureau of Reclamation, National Wild and Scenic River, National Wildlife Refuge, Public Domain Land, Wilderness, Wilderness Study Area, Wildlife Management Area, Bureau of Indian Affairs, Bureau of Land Management, Department of Justice, Forest Service, Fish and Wildlife Service, National Park Service.

Date of Government Version: 12/31/2005 Date Data Arrived at EDR: 02/06/2006 Date Made Active in Reports: 01/11/2007

Number of Days to Update: 339

Source: U.S. Geological Survey Telephone: 888-275-8747 Last EDR Contact: 07/22/2011

Next Scheduled EDR Contact: 10/31/2011

Data Release Frequency: N/A

PCB TRANSFORMER: PCB Transformer Registration Database

The database of PCB transformer registrations that includes all PCB registration submittals.

Date of Government Version: 01/01/2008 Date Data Arrived at EDR: 02/18/2009 Date Made Active in Reports: 05/29/2009

Number of Days to Update: 100

Source: Environmental Protection Agency

Telephone: 202-566-0517 Last EDR Contact: 08/05/2011

Next Scheduled EDR Contact: 11/14/2011 Data Release Frequency: Varies

## **EDR PROPRIETARY RECORDS**

### **EDR Proprietary Records**

Manufactured Gas Plants: EDR Proprietary Manufactured Gas Plants

The EDR Proprietary Manufactured Gas Plant Database includes records of coal gas plants (manufactured gas plants) compiled by EDR's researchers. Manufactured gas sites were used in the United States from the 1800's to 1950's to produce a gas that could be distributed and used as fuel. These plants used whale oil, rosin, coal, or a mixture of coal, oil, and water that also produced a significant amount of waste. Many of the byproducts of the gas production, such as coal tar (oily waste containing volatile and non-volatile chemicals), sludges, oils and other compounds are potentially hazardous to human health and the environment. The byproduct from this process was frequently disposed of directly at the plant site and can remain or spread slowly, serving as a continuous source of soil and groundwater contamination.

Date of Government Version: N/A Date Data Arrived at EDR: N/A Date Made Active in Reports: N/A

Number of Days to Update: N/A

Source: EDR, Inc. Telephone: N/A Last EDR Contact: N/A

Next Scheduled EDR Contact: N/A

Data Release Frequency: No Update Planned

EDR Historical Auto Stations: EDR Proprietary Historic Gas Stations

EDR has searched selected national collections of business directories and has collected listings of potential gas station/filling station/service station sites that were available to EDR researchers. EDR's review was limited to those categories of sources that might, in EDR's opinion, include gas station/filling station/service station establishments. The categories reviewed included, but were not limited to gas, gas station, gasoline station, filling station, auto, automobile repair, auto service station, service station, etc.

Date of Government Version: N/A Date Data Arrived at EDR: N/A Date Made Active in Reports: N/A Number of Days to Update: N/A

Source: EDR, Inc. Telephone: N/A Last EDR Contact: N/A

Next Scheduled EDR Contact: N/A Data Release Frequency: Varies

EDR Historical Cleaners: EDR Proprietary Historic Dry Cleaners

EDR has searched selected national collections of business directories and has collected listings of potential dry cleaner sites that were available to EDR researchers. EDR's review was limited to those categories of sources that might, in EDR's opinion, include dry cleaning establishments. The categories reviewed included, but were not limited to dry cleaners, cleaners, laundry, laundromat, cleaning/laundry, wash & dry etc.

Date of Government Version: N/A Date Data Arrived at EDR: N/A Date Made Active in Reports: N/A

Number of Days to Update: N/A

Source: EDR, Inc. Telephone: N/A Last EDR Contact: N/A

Next Scheduled EDR Contact: N/A Data Release Frequency: Varies

### **COUNTY RECORDS**

### ALAMEDA COUNTY:

### Contaminated Sites

A listing of contaminated sites overseen by the Toxic Release Program (oil and groundwater contamination from chemical releases and spills) and the Leaking Underground Storage Tank Program (soil and ground water contamination from leaking petroleum USTs).

Date of Government Version: 07/21/2011 Date Data Arrived at EDR: 07/21/2011 Date Made Active in Reports: 08/11/2011

Number of Days to Update: 21

Source: Alameda County Environmental Health Services

Telephone: 510-567-6700 Last EDR Contact: 10/03/2011

Next Scheduled EDR Contact: 01/16/2012 Data Release Frequency: Semi-Annually

### **Underground Tanks**

Underground storage tank sites located in Alameda county.

Date of Government Version: 07/21/2011 Date Data Arrived at EDR: 07/21/2011 Date Made Active in Reports: 08/11/2011

Number of Days to Update: 21

Source: Alameda County Environmental Health Services

Telephone: 510-567-6700 Last EDR Contact: 10/03/2011

Next Scheduled EDR Contact: 01/16/2012 Data Release Frequency: Semi-Annually

BUTTE COUNTY:

CUPA Facility Listing
Cupa facility list.

Date of Government Version: 03/29/2011 Date Data Arrived at EDR: 04/20/2011 Date Made Active in Reports: 05/17/2011

Number of Days to Update: 27

Source: Public Health Department Telephone: 530-538-7149 Last EDR Contact: 07/18/2011

Next Scheduled EDR Contact: 10/31/2011 Data Release Frequency: Varies

#### COLUSA COUNTY:

CUPA Facility List Cupa facility list.

> Date of Government Version: 12/01/2010 Date Data Arrived at EDR: 04/20/2011 Date Made Active in Reports: 05/17/2011

Number of Days to Update: 27

Source: Health & Human Services Telephone: 530-458-0396 Last EDR Contact: 10/04/2011

Next Scheduled EDR Contact: 10/31/2011 Data Release Frequency: Varies

### CONTRA COSTA COUNTY:

### Site List

List includes sites from the underground tank, hazardous waste generator and business plan/2185 programs.

Date of Government Version: 08/30/2011 Date Data Arrived at EDR: 08/31/2011 Date Made Active in Reports: 09/19/2011

Number of Days to Update: 19

Source: Contra Costa Health Services Department

Telephone: 925-646-2286 Last EDR Contact: 08/09/2011

Next Scheduled EDR Contact: 11/21/2011 Data Release Frequency: Semi-Annually

### EL DORADO COUNTY:

CUPA Facility List
CUPA facility list.

Date of Government Version: 09/09/2011 Date Data Arrived at EDR: 09/09/2011 Date Made Active in Reports: 10/03/2011

Number of Days to Update: 24

Source: El Dorado County Environmental Management Department

Telephone: 530-621-6623 Last EDR Contact: 08/22/2011

Next Scheduled EDR Contact: 11/21/2011 Data Release Frequency: Varies

## FRESNO COUNTY:

### **CUPA Resources List**

Certified Unified Program Agency. CUPA's are responsible for implementing a unified hazardous materials and hazardous waste management regulatory program. The agency provides oversight of businesses that deal with hazardous materials, operate underground storage tanks or aboveground storage tanks.

Date of Government Version: 07/18/2011 Date Data Arrived at EDR: 07/19/2011 Date Made Active in Reports: 08/11/2011

Number of Days to Update: 23

Source: Dept. of Community Health Telephone: 559-445-3271 Last EDR Contact: 07/18/2011

Next Scheduled EDR Contact: 10/31/2011 Data Release Frequency: Semi-Annually

### **HUMBOLDT COUNTY:**

**CUPA Facility List** 

CUPA facility list.

Date of Government Version: 02/08/2011 Date Data Arrived at EDR: 03/03/2011 Date Made Active in Reports: 03/24/2011

Number of Days to Update: 21

Source: Humboldt County Environmental Health

Telephone: N/A

Last EDR Contact: 09/27/2011

Next Scheduled EDR Contact: 12/12/2011

Data Release Frequency: Varies

INYO COUNTY:

**CUPA Facility List** Cupa facility list.

> Date of Government Version: 09/12/2011 Date Data Arrived at EDR: 09/13/2011 Date Made Active in Reports: 10/03/2011

Number of Days to Update: 20

Source: Inyo County Environmental Health Services

Telephone: 760-878-0238 Last EDR Contact: 09/12/2011

Next Scheduled EDR Contact: 12/12/2011

Data Release Frequency: Varies

KERN COUNTY:

Underground Storage Tank Sites & Tank Listing Kern County Sites and Tanks Listing.

> Date of Government Version: 08/31/2010 Date Data Arrived at EDR: 09/01/2010 Date Made Active in Reports: 09/30/2010

Number of Days to Update: 29

Source: Kern County Environment Health Services Department

Telephone: 661-862-8700 Last EDR Contact: 09/13/2011

Next Scheduled EDR Contact: 11/28/2011 Data Release Frequency: Quarterly

KINGS COUNTY:

**CUPA Facility List** 

A listing of sites included in the county?s Certified Unified Program Agency database. California?s Secretary for Environmental Protection established the unified hazardous materials and hazardous waste regulatory program as required by chapter 6.11 of the California Health and Safety Code. The Unified Program consolidates the administration, permits, inspections, and enforcement activities.

Date of Government Version: 06/09/2011 Date Data Arrived at EDR: 06/09/2011 Date Made Active in Reports: 07/08/2011

Number of Days to Update: 29

Source: Kings County Department of Public Health

Telephone: 559-584-1411 Last EDR Contact: 09/26/2011

Next Scheduled EDR Contact: 12/12/2011 Data Release Frequency: Varies

LOS ANGELES COUNTY:

San Gabriel Valley Areas of Concern

San Gabriel Valley areas where VOC contamination is at or above the MCL as designated by region 9 EPA office.

Date of Government Version: 03/30/2009 Date Data Arrived at EDR: 03/31/2009 Date Made Active in Reports: 10/23/2009

Number of Days to Update: 206

Source: EPA Region 9 Telephone: 415-972-3178 Last EDR Contact: 09/26/2011

Next Scheduled EDR Contact: 01/09/2012 Data Release Frequency: No Update Planned

HMS: Street Number List

Industrial Waste and Underground Storage Tank Sites.

Date of Government Version: 07/28/2011 Date Data Arrived at EDR: 09/13/2011 Date Made Active in Reports: 10/07/2011

Number of Days to Update: 24

Source: Department of Public Works

Telephone: 626-458-3517 Last EDR Contact: 07/18/2011

Next Scheduled EDR Contact: 10/31/2011 Data Release Frequency: Semi-Annually

List of Solid Waste Facilities

Solid Waste Facilities in Los Angeles County.

Date of Government Version: 07/25/2011 Date Data Arrived at EDR: 07/27/2011 Date Made Active in Reports: 08/11/2011

Number of Days to Update: 15

Source: La County Department of Public Works

Telephone: 818-458-5185 Last EDR Contact: 07/27/2011

Next Scheduled EDR Contact: 11/07/2011 Data Release Frequency: Varies

City of Los Angeles Landfills

Landfills owned and maintained by the City of Los Angeles.

Date of Government Version: 03/05/2009 Date Data Arrived at EDR: 03/10/2009 Date Made Active in Reports: 04/08/2009

Number of Days to Update: 29

Source: Engineering & Construction Division

Telephone: 213-473-7869 Last EDR Contact: 08/23/2011

Next Scheduled EDR Contact: 12/05/2011 Data Release Frequency: Varies

Site Mitigation List

Industrial sites that have had some sort of spill or complaint.

Date of Government Version: 02/09/2011 Date Data Arrived at EDR: 02/09/2011 Date Made Active in Reports: 03/04/2011

Number of Days to Update: 23

Source: Community Health Services Telephone: 323-890-7806 Last EDR Contact: 07/22/2011

Next Scheduled EDR Contact: 11/07/2011 Data Release Frequency: Annually

City of El Segundo Underground Storage Tank

Underground storage tank sites located in El Segundo city.

Date of Government Version: 02/03/2011 Date Data Arrived at EDR: 02/08/2011 Date Made Active in Reports: 03/03/2011

Number of Days to Update: 23

Source: City of El Segundo Fire Department

Telephone: 310-524-2236 Last EDR Contact: 07/25/2011

Next Scheduled EDR Contact: 11/07/2011 Data Release Frequency: Semi-Annually

City of Long Beach Underground Storage Tank

Underground storage tank sites located in the city of Long Beach.

Date of Government Version: 03/28/2003 Date Data Arrived at EDR: 10/23/2003 Date Made Active in Reports: 11/26/2003

Number of Days to Update: 34

Source: City of Long Beach Fire Department

Telephone: 562-570-2563 Last EDR Contact: 05/02/2011

Next Scheduled EDR Contact: 11/14/2011 Data Release Frequency: Annually

City of Torrance Underground Storage Tank

Underground storage tank sites located in the city of Torrance.

Date of Government Version: 07/18/2011 Date Data Arrived at EDR: 07/21/2011 Date Made Active in Reports: 08/11/2011

Number of Days to Update: 21

Source: City of Torrance Fire Department

Telephone: 310-618-2973 Last EDR Contact: 07/18/2011

Next Scheduled EDR Contact: 10/31/2011 Data Release Frequency: Semi-Annually

MADERA COUNTY:

### **CUPA Facility List**

A listing of sites included in the county?s Certified Unified Program Agency database. California?s Secretary for Environmental Protection established the unified hazardous materials and hazardous waste regulatory program as required by chapter 6.11 of the California Health and Safety Code. The Unified Program consolidates the administration, permits, inspections, and enforcement activities.

Date of Government Version: 09/13/2011 Date Data Arrived at EDR: 09/13/2011 Date Made Active in Reports: 10/04/2011

Number of Days to Update: 21

Source: Madera County Environmental Health

Telephone: 559-675-7823 Last EDR Contact: 09/12/2011

Next Scheduled EDR Contact: 12/12/2011 Data Release Frequency: Varies

### MARIN COUNTY:

Underground Storage Tank Sites

Currently permitted USTs in Marin County.

Date of Government Version: 07/15/2011 Date Data Arrived at EDR: 07/25/2011 Date Made Active in Reports: 08/11/2011

Number of Days to Update: 17

Source: Public Works Department Waste Management

Telephone: 415-499-6647 Last EDR Contact: 07/11/2011

Next Scheduled EDR Contact: 10/24/2011 Data Release Frequency: Semi-Annually

### MERCED COUNTY:

CUPA Facility List

CUPA facility list.

Date of Government Version: 06/06/2011 Date Data Arrived at EDR: 06/06/2011 Date Made Active in Reports: 06/15/2011

Number of Days to Update: 9

Source: Merced County Environmental Health

Telephone: 209-381-1094 Last EDR Contact: 09/12/2011

Next Scheduled EDR Contact: 12/12/2011 Data Release Frequency: Varies

## MONTEREY COUNTY:

**CUPA Facility Listing** 

CUPA Program listing from the Environmental Health Division.

Date of Government Version: 07/07/2011 Date Data Arrived at EDR: 07/08/2011 Date Made Active in Reports: 08/11/2011

Number of Days to Update: 34

Source: Monterey County Health Department

Telephone: 831-796-1297 Last EDR Contact: 08/31/2011

Next Scheduled EDR Contact: 12/12/2011 Data Release Frequency: Varies

### NAPA COUNTY:

Sites With Reported Contamination

A listing of leaking underground storage tank sites located in Napa county.

Date of Government Version: 07/09/2008 Date Data Arrived at EDR: 07/09/2008 Date Made Active in Reports: 07/31/2008

Number of Days to Update: 22

Source: Napa County Department of Environmental Management

Telephone: 707-253-4269 Last EDR Contact: 09/06/2011

Next Scheduled EDR Contact: 12/19/2011 Data Release Frequency: No Update Planned

Closed and Operating Underground Storage Tank Sites

Underground storage tank sites located in Napa county.

Date of Government Version: 01/15/2008 Date Data Arrived at EDR: 01/16/2008 Date Made Active in Reports: 02/08/2008

Number of Days to Update: 23

Source: Napa County Department of Environmental Management

Telephone: 707-253-4269 Last EDR Contact: 09/06/2011

Next Scheduled EDR Contact: 12/19/2011 Data Release Frequency: No Update Planned

#### **NEVADA COUNTY:**

CUPA Facility List
CUPA facility list.

Date of Government Version: 08/22/2011 Date Data Arrived at EDR: 08/23/2011 Date Made Active in Reports: 09/19/2011

Number of Days to Update: 27

Source: Community Development Agency

Telephone: 530-265-1467 Last EDR Contact: 08/22/2011

Next Scheduled EDR Contact: 11/21/2011 Data Release Frequency: Varies

### **ORANGE COUNTY:**

List of Industrial Site Cleanups

Petroleum and non-petroleum spills.

Date of Government Version: 08/01/2011 Date Data Arrived at EDR: 08/23/2011 Date Made Active in Reports: 09/19/2011

Number of Days to Update: 27

Source: Health Care Agency Telephone: 714-834-3446 Last EDR Contact: 08/17/2011

Next Scheduled EDR Contact: 11/28/2011 Data Release Frequency: Annually

List of Underground Storage Tank Cleanups

Orange County Underground Storage Tank Cleanups (LUST).

Date of Government Version: 08/02/2011 Date Data Arrived at EDR: 08/23/2011 Date Made Active in Reports: 10/03/2011

Number of Days to Update: 41

Source: Health Care Agency Telephone: 714-834-3446 Last EDR Contact: 08/17/2011

Next Scheduled EDR Contact: 11/28/2011 Data Release Frequency: Quarterly

List of Underground Storage Tank Facilities

Orange County Underground Storage Tank Facilities (UST).

Date of Government Version: 08/01/2011 Date Data Arrived at EDR: 08/23/2011 Date Made Active in Reports: 09/16/2011

Number of Days to Update: 24

Source: Health Care Agency Telephone: 714-834-3446 Last EDR Contact: 08/17/2011

Next Scheduled EDR Contact: 11/28/2011 Data Release Frequency: Quarterly

## PLACER COUNTY:

Master List of Facilities

List includes aboveground tanks, underground tanks and cleanup sites.

Date of Government Version: 06/20/2011 Date Data Arrived at EDR: 06/21/2011 Date Made Active in Reports: 07/08/2011

Number of Days to Update: 17

Source: Placer County Health and Human Services

Telephone: 530-889-7312 Last EDR Contact: 09/12/2011

Next Scheduled EDR Contact: 12/26/2011 Data Release Frequency: Semi-Annually

### RIVERSIDE COUNTY:

Listing of Underground Tank Cleanup Sites

Riverside County Underground Storage Tank Cleanup Sites (LUST).

Date of Government Version: 07/14/2011 Date Data Arrived at EDR: 07/22/2011 Date Made Active in Reports: 08/11/2011

Number of Days to Update: 20

Source: Department of Environmental Health

Telephone: 951-358-5055 Last EDR Contact: 09/26/2011

Next Scheduled EDR Contact: 01/09/2012 Data Release Frequency: Quarterly

Underground Storage Tank Tank List

Underground storage tank sites located in Riverside county.

Date of Government Version: 07/20/2011 Date Data Arrived at EDR: 07/22/2011 Date Made Active in Reports: 08/11/2011

Number of Days to Update: 20

Source: Department of Environmental Health

Telephone: 951-358-5055 Last EDR Contact: 09/26/2011

Next Scheduled EDR Contact: 01/26/2012 Data Release Frequency: Quarterly

### SACRAMENTO COUNTY:

Toxic Site Clean-Up List

List of sites where unauthorized releases of potentially hazardous materials have occurred.

Date of Government Version: 05/02/2011 Date Data Arrived at EDR: 07/19/2011 Date Made Active in Reports: 08/11/2011

Number of Days to Update: 23

Source: Sacramento County Environmental Management

Telephone: 916-875-8406 Last EDR Contact: 10/07/2011

Next Scheduled EDR Contact: 01/23/2012 Data Release Frequency: Quarterly

Master Hazardous Materials Facility List

Any business that has hazardous materials on site - hazardous material storage sites, underground storage tanks, waste generators.

Date of Government Version: 05/02/2011 Date Data Arrived at EDR: 07/19/2011 Date Made Active in Reports: 08/11/2011

Number of Days to Update: 23

Source: Sacramento County Environmental Management

Telephone: 916-875-8406 Last EDR Contact: 10/07/2011

Next Scheduled EDR Contact: 01/23/2012 Data Release Frequency: Quarterly

## SAN BERNARDINO COUNTY:

Hazardous Material Permits

This listing includes underground storage tanks, medical waste handlers/generators, hazardous materials handlers, hazardous waste generators, and waste oil generators/handlers.

Date of Government Version: 08/26/2011 Date Data Arrived at EDR: 08/31/2011 Date Made Active in Reports: 09/19/2011

Number of Days to Update: 19

Source: San Bernardino County Fire Department Hazardous Materials Division

Telephone: 909-387-3041 Last EDR Contact: 08/15/2011

Next Scheduled EDR Contact: 11/28/2011 Data Release Frequency: Quarterly

## SAN DIEGO COUNTY:

Hazardous Materials Management Division Database

The database includes: HE58 - This report contains the business name, site address, business phone number, establishment 'H' permit number, type of permit, and the business status. HE17 - In addition to providing the same information provided in the HE58 listing, HE17 provides inspection dates, violations received by the establishment, hazardous waste generated, the quantity, method of storage, treatment/disposal of waste and the hauler, and information on underground storage tanks. Unauthorized Release List - Includes a summary of environmental contamination cases in San Diego County (underground tank cases, non-tank cases, groundwater contamination, and soil contamination are included.)

Date of Government Version: 09/09/2010 Date Data Arrived at EDR: 09/15/2010 Date Made Active in Reports: 09/29/2010

Number of Days to Update: 14

Source: Hazardous Materials Management Division

Telephone: 619-338-2268 Last EDR Contact: 09/16/2011

Next Scheduled EDR Contact: 12/26/2011 Data Release Frequency: Quarterly

Solid Waste Facilities

San Diego County Solid Waste Facilities.

Date of Government Version: 10/01/2010 Date Data Arrived at EDR: 11/16/2010 Date Made Active in Reports: 01/25/2011

Number of Days to Update: 70

Source: Department of Health Services

Telephone: 619-338-2209 Last EDR Contact: 08/01/2011

Next Scheduled EDR Contact: 11/14/2011 Data Release Frequency: Varies

**Environmental Case Listing** 

The listing contains all underground tank release cases and projects pertaining to properties contaminated with hazardous substances that are actively under review by the Site Assessment and Mitigation Program.

Date of Government Version: 03/23/2010 Date Data Arrived at EDR: 06/15/2010 Date Made Active in Reports: 07/09/2010

Number of Days to Update: 24

Source: San Diego County Department of Environmental Health

Telephone: 619-338-2371 Last EDR Contact: 09/12/2011

Next Scheduled EDR Contact: 12/26/2011 Data Release Frequency: No Update Planned

SAN FRANCISCO COUNTY:

**Local Oversite Facilities** 

A listing of leaking underground storage tank sites located in San Francisco county.

Date of Government Version: 09/19/2008 Date Data Arrived at EDR: 09/19/2008 Date Made Active in Reports: 09/29/2008

Number of Days to Update: 10

Source: Department Of Public Health San Francisco County

Telephone: 415-252-3920 Last EDR Contact: 08/15/2011

Next Scheduled EDR Contact: 11/28/2011 Data Release Frequency: Quarterly

Underground Storage Tank Information

Underground storage tank sites located in San Francisco county.

Date of Government Version: 11/29/2010 Date Data Arrived at EDR: 03/10/2011 Date Made Active in Reports: 03/15/2011

Number of Days to Update: 5

Source: Department of Public Health

Telephone: 415-252-3920 Last EDR Contact: 08/15/2011

Next Scheduled EDR Contact: 11/28/2011 Data Release Frequency: Quarterly

SAN JOAQUIN COUNTY:

San Joaquin Co. UST

A listing of underground storage tank locations in San Joaquin county.

Date of Government Version: 06/27/2011 Date Data Arrived at EDR: 06/29/2011 Date Made Active in Reports: 07/08/2011

Number of Days to Update: 9

Source: Environmental Health Department Telephone: N/A

Last EDR Contact: 09/26/2011

Next Scheduled EDR Contact: 01/09/2012 Data Release Frequency: Semi-Annually

SAN LUIS OBISPO COUNTY:

**CUPA Facility List** 

Cupa Facility List.

Date of Government Version: 09/12/2011 Date Data Arrived at EDR: 09/13/2011 Date Made Active in Reports: 10/07/2011

Number of Days to Update: 24

Source: San Luis Obispo County Public Health Department

Telephone: 805-781-5596 Last EDR Contact: 09/12/2011

Next Scheduled EDR Contact: 12/12/2011 Data Release Frequency: Varies

#### SAN MATEO COUNTY:

**Business Inventory** 

List includes Hazardous Materials Business Plan, hazardous waste generators, and underground storage tanks.

Date of Government Version: 07/13/2011 Date Data Arrived at EDR: 07/15/2011 Date Made Active in Reports: 08/11/2011

Number of Days to Update: 27

Source: San Mateo County Environmental Health Services Division

Telephone: 650-363-1921 Last EDR Contact: 09/19/2011

Next Scheduled EDR Contact: 01/12/2012 Data Release Frequency: Annually

Fuel Leak List

A listing of leaking underground storage tank sites located in San Mateo county.

Date of Government Version: 06/20/2011 Date Data Arrived at EDR: 06/21/2011 Date Made Active in Reports: 07/15/2011

Number of Days to Update: 24

Source: San Mateo County Environmental Health Services Division

Telephone: 650-363-1921 Last EDR Contact: 09/19/2011

Next Scheduled EDR Contact: 01/02/2012 Data Release Frequency: Semi-Annually

## SANTA BARBARA COUNTY:

**CUPA Facility Listing** 

CUPA Program Listing from the Environmental Health Services division.

Date of Government Version: 09/08/2011 Date Data Arrived at EDR: 09/09/2011 Date Made Active in Reports: 10/07/2011

Number of Days to Update: 28

Source: Santa Barbara County Public Health Department

Telephone: 805-686-8167 Last EDR Contact: 08/31/2011

Next Scheduled EDR Contact: 12/12/2011 Data Release Frequency: Varies

### SANTA CLARA COUNTY:

HIST LUST - Fuel Leak Site Activity Report

A listing of open and closed leaking underground storage tanks. This listing is no longer updated by the county. Leaking underground storage tanks are now handled by the Department of Environmental Health.

Date of Government Version: 03/29/2005 Date Data Arrived at EDR: 03/30/2005 Date Made Active in Reports: 04/21/2005

Number of Days to Update: 22

Source: Santa Clara Valley Water District

Telephone: 408-265-2600 Last EDR Contact: 03/23/2009

Next Scheduled EDR Contact: 06/22/2009 Data Release Frequency: No Update Planned

LOP Listing

A listing of leaking underground storage tanks located in Santa Clara county.

Date of Government Version: 07/20/2011 Date Data Arrived at EDR: 08/11/2011 Date Made Active in Reports: 09/09/2011

Number of Days to Update: 29

Source: Department of Environmental Health

Telephone: 408-918-3417 Last EDR Contact: 09/06/2011

Next Scheduled EDR Contact: 12/19/2011 Data Release Frequency: Annually

### Hazardous Material Facilities

Hazardous material facilities, including underground storage tank sites.

Date of Government Version: 09/01/2011 Date Data Arrived at EDR: 09/01/2011 Date Made Active in Reports: 10/03/2011

Number of Days to Update: 32

Source: City of San Jose Fire Department

Telephone: 408-535-7694 Last EDR Contact: 08/31/2011

Next Scheduled EDR Contact: 11/28/2011 Data Release Frequency: Annually

### SANTA CRUZ COUNTY:

### **CUPA Facility List**

CUPA facility listing.

Date of Government Version: 08/31/2011 Date Data Arrived at EDR: 08/31/2011 Date Made Active in Reports: 09/09/2011

Number of Days to Update: 9

Source: Santa Cruz County Environmental Health

Telephone: 831-464-2761 Last EDR Contact: 08/31/2011

Next Scheduled EDR Contact: 12/12/2011 Data Release Frequency: Varies

### SHASTA COUNTY:

### **CUPA Facility List**

Cupa Facility List.

Date of Government Version: 08/31/2011 Date Data Arrived at EDR: 08/31/2011 Date Made Active in Reports: 09/19/2011

Number of Days to Update: 19

Source: Shasta County Department of Resource Management

Telephone: 530-225-5789 Last EDR Contact: 08/31/2011

Next Scheduled EDR Contact: 12/12/2011 Data Release Frequency: Varies

### SOLANO COUNTY:

## Leaking Underground Storage Tanks

A listing of leaking underground storage tank sites located in Solano county.

Date of Government Version: 06/09/2011 Date Data Arrived at EDR: 06/29/2011 Date Made Active in Reports: 07/08/2011

Number of Days to Update: 9

Source: Solano County Department of Environmental Management

Telephone: 707-784-6770 Last EDR Contact: 09/19/2011

Next Scheduled EDR Contact: 01/02/2012 Data Release Frequency: Quarterly

### **Underground Storage Tanks**

Underground storage tank sites located in Solano county.

Date of Government Version: 06/09/2011 Date Data Arrived at EDR: 07/01/2011 Date Made Active in Reports: 07/13/2011

Number of Days to Update: 12

Source: Solano County Department of Environmental Management

Telephone: 707-784-6770 Last EDR Contact: 09/19/2011

Next Scheduled EDR Contact: 01/02/2012 Data Release Frequency: Quarterly

## SONOMA COUNTY:

### Leaking Underground Storage Tank Sites

A listing of leaking underground storage tank sites located in Sonoma county.

Date of Government Version: 04/05/2011 Date Data Arrived at EDR: 04/06/2011 Date Made Active in Reports: 05/12/2011

Number of Days to Update: 36

Source: Department of Health Services

Telephone: 707-565-6565 Last EDR Contact: 10/03/2011

Next Scheduled EDR Contact: 01/16/2012 Data Release Frequency: Quarterly

### SUTTER COUNTY:

### **Underground Storage Tanks**

Underground storage tank sites located in Sutter county.

Date of Government Version: 06/13/2011 Date Data Arrived at EDR: 06/14/2011 Date Made Active in Reports: 07/13/2011

Number of Days to Update: 29

Source: Sutter County Department of Agriculture

Telephone: 530-822-7500 Last EDR Contact: 09/12/2011

Next Scheduled EDR Contact: 12/26/2011 Data Release Frequency: Semi-Annually

### **VENTURA COUNTY:**

Business Plan, Hazardous Waste Producers, and Operating Underground Tanks

The BWT list indicates by site address whether the Environmental Health Division has Business Plan (B), Waste Producer (W), and/or Underground Tank (T) information.

Date of Government Version: 07/26/2011 Date Data Arrived at EDR: 08/26/2011 Date Made Active in Reports: 09/19/2011

Number of Days to Update: 24

Source: Ventura County Environmental Health Division

Telephone: 805-654-2813 Last EDR Contact: 08/23/2011

Next Scheduled EDR Contact: 12/05/2011 Data Release Frequency: Quarterly

### Inventory of Illegal Abandoned and Inactive Sites

Ventura County Inventory of Closed, Illegal Abandoned, and Inactive Sites.

Date of Government Version: 04/01/2011 Date Data Arrived at EDR: 04/07/2011 Date Made Active in Reports: 05/12/2011

Number of Days to Update: 35

Source: Environmental Health Division

Telephone: 805-654-2813 Last EDR Contact: 08/22/2011

Next Scheduled EDR Contact: 10/24/2011 Data Release Frequency: Annually

## Listing of Underground Tank Cleanup Sites

Ventura County Underground Storage Tank Cleanup Sites (LUST).

Date of Government Version: 05/29/2008 Date Data Arrived at EDR: 06/24/2008 Date Made Active in Reports: 07/31/2008

Number of Days to Update: 37

Source: Environmental Health Division

Telephone: 805-654-2813 Last EDR Contact: 08/23/2011

Next Scheduled EDR Contact: 12/05/2011 Data Release Frequency: Quarterly

### Medical Waste Program List

To protect public health and safety and the environment from potential exposure to disease causing agents, the Environmental Health Division Medical Waste Program regulates the generation, handling, storage, treatment and disposal of medical waste throughout the County.

Date of Government Version: 07/26/2011 Date Data Arrived at EDR: 08/08/2011 Date Made Active in Reports: 09/09/2011

Number of Days to Update: 32

Source: Ventura County Resource Management Agency

Telephone: 805-654-2813 Last EDR Contact: 08/01/2011

Next Scheduled EDR Contact: 11/14/2011 Data Release Frequency: Quarterly

Underground Tank Closed Sites List

Ventura County Operating Underground Storage Tank Sites (UST)/Underground Tank Closed Sites List.

Date of Government Version: 05/25/2011 Date Data Arrived at EDR: 06/21/2011 Date Made Active in Reports: 07/13/2011

Number of Days to Update: 22

Source: Environmental Health Division

Telephone: 805-654-2813 Last EDR Contact: 09/20/2011

Next Scheduled EDR Contact: 01/02/2012 Data Release Frequency: Quarterly

#### YOLO COUNTY:

Underground Storage Tank Comprehensive Facility Report Underground storage tank sites located in Yolo county.

Date of Government Version: 08/15/2011 Date Data Arrived at EDR: 08/23/2011 Date Made Active in Reports: 09/16/2011

Number of Days to Update: 24

Source: Yolo County Department of Health

Telephone: 530-666-8646 Last EDR Contact: 09/26/2011

Next Scheduled EDR Contact: 01/09/2012 Data Release Frequency: Annually

### YUBA COUNTY:

**CUPA Facility List** 

CUPA facility listing for Yuba County.

Date of Government Version: 08/23/2011 Date Data Arrived at EDR: 08/26/2011 Date Made Active in Reports: 09/19/2011

Number of Days to Update: 24

Source: Yuba County Environmental Health Department

Telephone: 530-749-7523 Last EDR Contact: 08/08/2011

Next Scheduled EDR Contact: 11/21/2011 Data Release Frequency: Varies

### OTHER DATABASE(S)

Depending on the geographic area covered by this report, the data provided in these specialty databases may or may not be complete. For example, the existence of wetlands information data in a specific report does not mean that all wetlands in the area covered by the report are included. Moreover, the absence of any reported wetlands information does not necessarily mean that wetlands do not exist in the area covered by the report.

CT MANIFEST: Hazardous Waste Manifest Data

Facility and manifest data. Manifest is a document that lists and tracks hazardous waste from the generator through transporters to a tsd facility.

Date of Government Version: 12/31/2007 Date Data Arrived at EDR: 08/26/2009 Date Made Active in Reports: 09/11/2009

Number of Days to Update: 16

Source: Department of Environmental Protection

Telephone: 860-424-3375 Last EDR Contact: 08/26/2011

Next Scheduled EDR Contact: 12/05/2011 Data Release Frequency: Annually

NJ MANIFEST: Manifest Information

Hazardous waste manifest information.

Date of Government Version: 12/31/2010 Date Data Arrived at EDR: 07/20/2011 Date Made Active in Reports: 08/11/2011

Number of Days to Update: 22

Source: Department of Environmental Protection

Telephone: N/A

Last EDR Contact: 07/20/2011

Next Scheduled EDR Contact: 10/31/2011 Data Release Frequency: Annually

NY MANIFEST: Facility and Manifest Data

Manifest is a document that lists and tracks hazardous waste from the generator through transporters to a TSD

acility.

Date of Government Version: 08/01/2011 Date Data Arrived at EDR: 08/09/2011 Date Made Active in Reports: 09/16/2011

Number of Days to Update: 38

Source: Department of Environmental Conservation

Telephone: 518-402-8651 Last EDR Contact: 08/09/2011

Next Scheduled EDR Contact: 11/21/2011 Data Release Frequency: Annually

PA MANIFEST: Manifest Information
Hazardous waste manifest information.

Date of Government Version: 12/31/2008 Date Data Arrived at EDR: 12/01/2009 Date Made Active in Reports: 12/14/2009

Number of Days to Update: 13

Source: Department of Environmental Protection

Telephone: 717-783-8990 Last EDR Contact: 09/26/2011

Next Scheduled EDR Contact: 01/09/2012 Data Release Frequency: Annually

RI MANIFEST: Manifest information
Hazardous waste manifest information

Date of Government Version: 12/31/2010 Date Data Arrived at EDR: 06/24/2011 Date Made Active in Reports: 06/30/2011

Number of Days to Update: 6

Source: Department of Environmental Management

Telephone: 401-222-2797 Last EDR Contact: 08/31/2011

Next Scheduled EDR Contact: 12/12/2011 Data Release Frequency: Annually

WI MANIFEST: Manifest Information
Hazardous waste manifest information.

Date of Government Version: 12/31/2010 Date Data Arrived at EDR: 08/19/2011 Date Made Active in Reports: 09/15/2011

Number of Days to Update: 27

Source: Department of Natural Resources

Telephone: N/A

Last EDR Contact: 09/19/2011

Next Scheduled EDR Contact: 01/02/2012 Data Release Frequency: Annually

Oil/Gas Pipelines: This data was obtained by EDR from the USGS in 1994. It is referred to by USGS as GeoData Digital Line Graphs from 1:100,000-Scale Maps. It was extracted from the transportation category including some oil, but primarily gas pipelines.

Electric Power Transmission Line Data Source: Rextag Strategies Corp. Telephone: (281) 769-2247

U.S. Electric Transmission and Power Plants Systems Digital GIS Data

Sensitive Receptors: There are individuals deemed sensitive receptors due to their fragile immune systems and special sensitivity to environmental discharges. These sensitive receptors typically include the elderly, the sick, and children. While the location of all sensitive receptors cannot be determined, EDR indicates those buildings and facilities - schools, daycares, hospitals, medical centers, and nursing homes - where individuals who are sensitive receptors are likely to be located.

## AHA Hospitals:

Source: American Hospital Association, Inc.

Telephone: 312-280-5991

The database includes a listing of hospitals based on the American Hospital Association's annual survey of hospitals.

Medical Centers: Provider of Services Listing

Source: Centers for Medicare & Medicaid Services

Telephone: 410-786-3000

A listing of hospitals with Medicare provider number, produced by Centers of Medicare & Medicaid Services,

a federal agency within the U.S. Department of Health and Human Services.

**Nursing Homes** 

Source: National Institutes of Health

Telephone: 301-594-6248

Information on Medicare and Medicaid certified nursing homes in the United States.

**Public Schools** 

Source: National Center for Education Statistics

Telephone: 202-502-7300

The National Center for Education Statistics' primary database on elementary

and secondary public education in the United States. It is a comprehensive, annual, national statistical database of all public elementary and secondary schools and school districts, which contains data that are

comparable across all states.

Private Schools

Source: National Center for Education Statistics

Telephone: 202-502-7300

The National Center for Education Statistics' primary database on private school locations in the United States.

Daycare Centers: Licensed Facilities Source: Department of Social Services

Telephone: 916-657-4041

Flood Zone Data: This data, available in select counties across the country, was obtained by EDR in 2003 & 2011 from the Federal Emergency Management Agency (FEMA). Data depicts 100-year and 500-year flood zones as defined by FEMA.

NWI: National Wetlands Inventory. This data, available in select counties across the country, was obtained by EDR in 2002 and 2005 from the U.S. Fish and Wildlife Service.

Scanned Digital USGS 7.5' Topographic Map (DRG)

Source: United States Geologic Survey

A digital raster graphic (DRG) is a scanned image of a U.S. Geological Survey topographic map. The map images are made by scanning published paper maps on high-resolution scanners. The raster image is georeferenced and fit to the Universal Transverse Mercator (UTM) projection.

## STREET AND ADDRESS INFORMATION

© 2010 Tele Atlas North America, Inc. All rights reserved. This material is proprietary and the subject of copyright protection and other intellectual property rights owned by or licensed to Tele Atlas North America, Inc. The use of this material is subject to the terms of a license agreement. You will be held liable for any unauthorized copying or disclosure of this material.