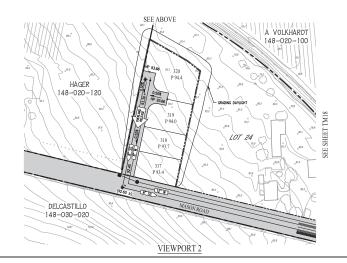


VIEWPORT 1



EARTHWORK SUMMARY								
DESCRIPTION	RAW CUT (CY)	RAW FILL (CY)	RAW NET (CY)					
LOT 321	605	2,000	1,395 IMPORT					
LOT 322	1,186	631	555 EXPORT					
LOTS 317-320	0	7,260	7260 IMPORT					
TOTAL	1.791	9.891	9210 IMPORT					

PRELIMINARY GRADING & UTILITY PLAN TENTATIVE MAP

MIDDLE GREEN VALLEY
SOLANO COUNTY CALIFORNIA

SCALE: 1" = 60" DATE: JULY 20, 2022

SAN RAMON (925) 866-0322

SAN RAMON (925) 866-0322

ROSEVILLE (916) 788-4456

WWW.SANDS.COM



WATER VALVE
LOT DEFINED ON LARGE LOT TENTATIVE MAP
OVERLAND RELEASE

EXISTING STORM DRAIN PIP STORM DRAIN MANHOLE

STORM DRAIN FIELD INLET

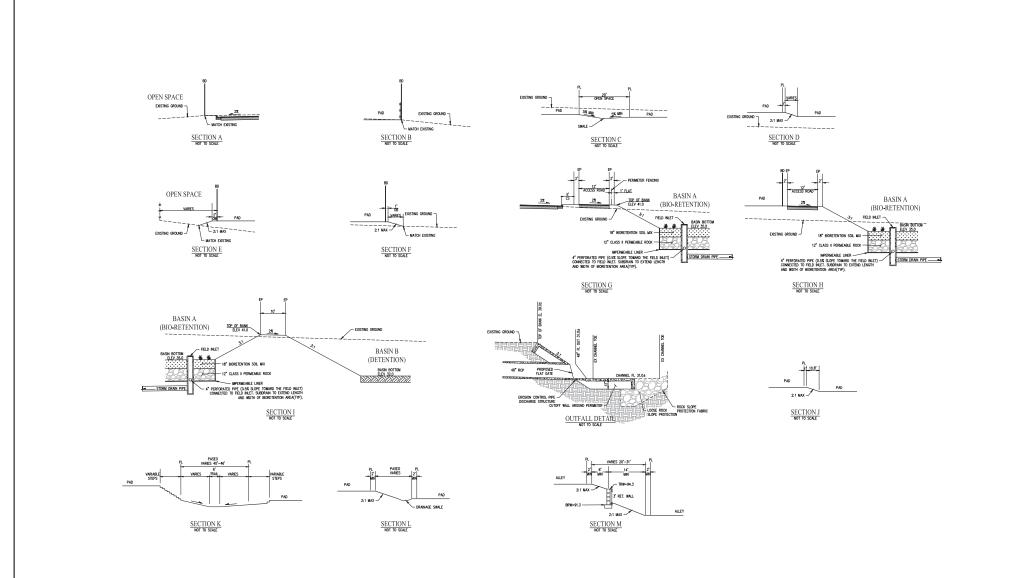
BLOW OFF

LEGEND

—(EX SD)—

LOT 9

100 Oppositorious - Convertino - Fernancia

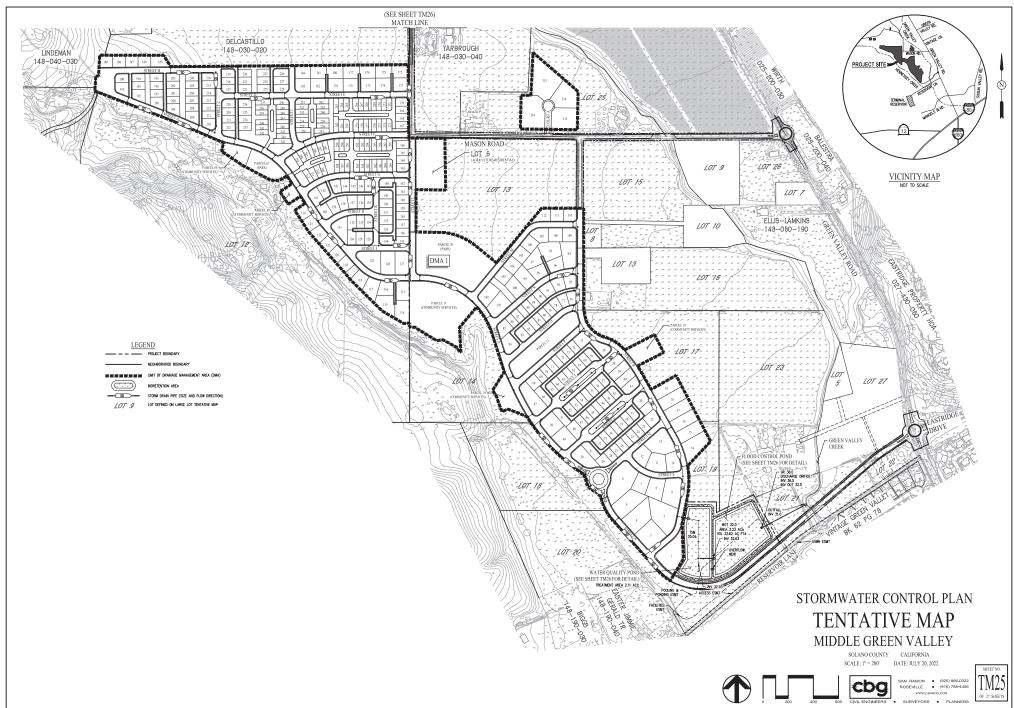


GRADING SECTIONS & DETAILS TENTATIVE MAP MIDDLE GREEN VALLEY

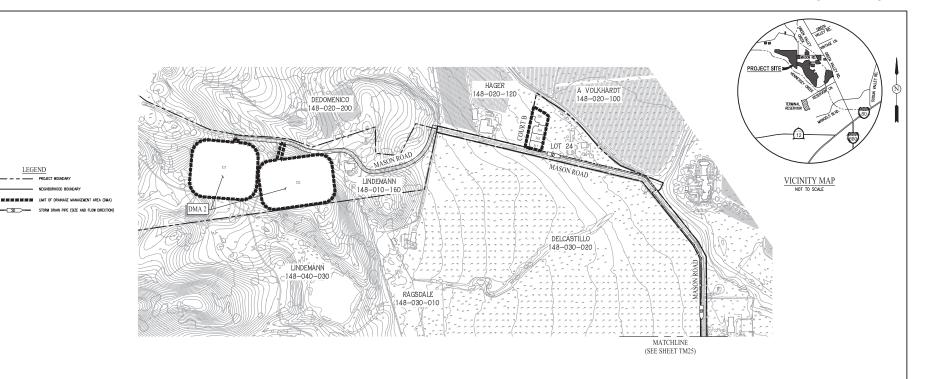
SOLANO COUNTY CALIFORNIA SCALE: 1" = NTS DATE: JULY 20, 2022





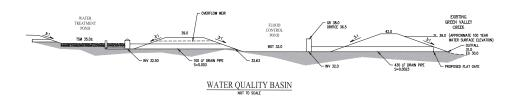


OVANA CONTROL STORMATER CONTROL



	DRAINAGE MANAGEMENT AREA SUMMARY								
DMA	DMA AREA (SF)	PERVIOUS AREA (SF)	IMPERVIOUS AREA (SF)	EFFECTIVE IMPERVIOUS AREA (SF)	REQUIRED TREATMENT AREA (SF)	PROVIDED TREATMENT AREA (SF)	PONDING DEPTH (IN)	TREATMENT TYPE	
1	5,759,059	3,889,059	1,870,000	2,258,906	90,356	91,887	6	BIORETENTION	
2	86,292	25,888	60,404	-	-	-	-	SELF TREATING	

NOTES: 1. PER BALANCE HYDROLOGY LLC. DATED 10/12/2021.



STORMWATER CONTROL PLAN TENTATIVE MAP MIDDLE GREEN VALLEY

SOLANO COUNTY CALIFORNIA SCALE: 1" = 200' DATE: JULY 20, 2022

SAN RAMON • (925) 866-0322 ROSEVILLE • (916) 788-4456



