

Benicia Road Complete Streets:Investments in Comfortable Streetscape

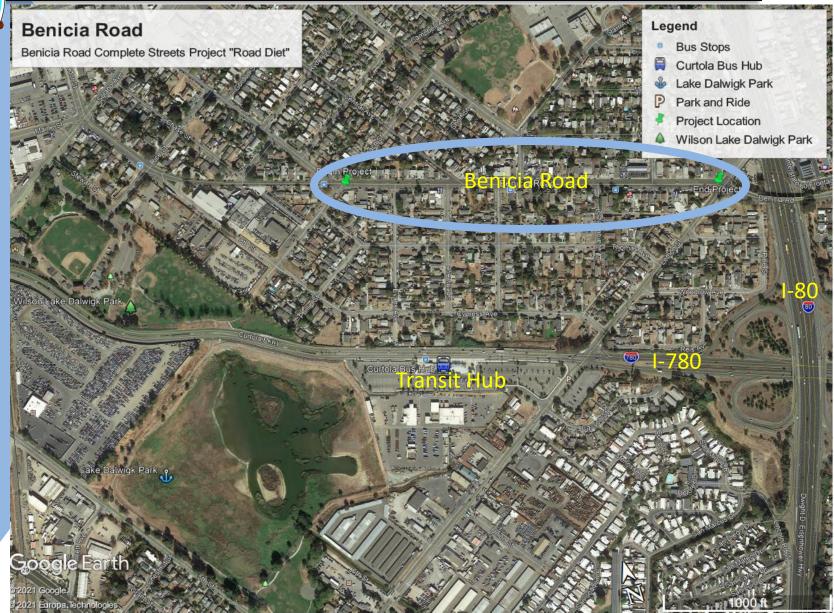
A Community Open House Presentation and Discussion on Planned Improvements along Benicia Road

Presented by Department of Resource Management

- Matt Tuggle, P.E., Engineering Manager
- Craig Pyle, P.E., Engineering Services Supervisor
- Frances Neade, Senior Engineering Technician



Benicia Road – Beach St. to Lemon St.





Benicia Road Existing Conditions



Community Highlights:

- Mixed residential and commercial zoning/buildings
- Investment corridor
- Walking community
- Access corridor for schools, Transit
 Hub, Parks, and Vallejo downtown

Investment Considerations:

- Existing 4 lane road
 - Higher critical speeds
 - Accident profile
 - No bike lanes
- Small transit stops
- Narrow sidewalks



Enhanced Mobility: A Comfortable Walk

Solutions for Better Mobility

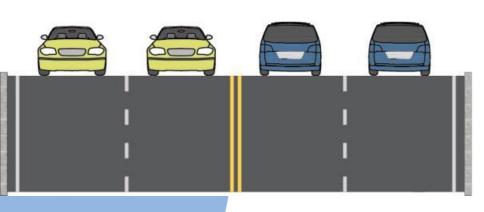
- New widened sidewalks
- ADA curb ramps
- New crosswalks with "bulb outs"
- Install rectangular rapid flashing beacon at crosswalks
- Enhanced transit stops



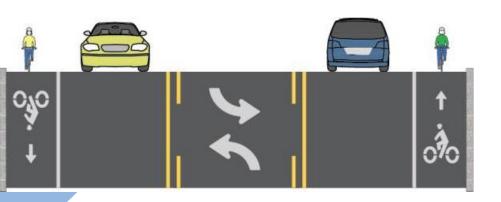


Road Diet: 4-Lanes Converted to 2-Lanes

Before Road Diet



After Road Diet







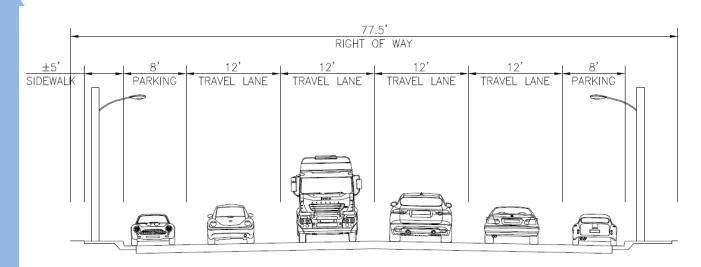


Road Diet: 4-Lanes Converted to 2-Lanes

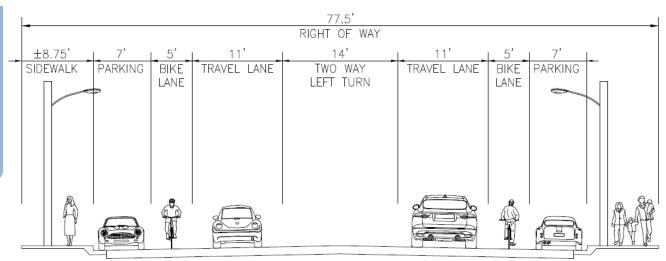




Design Layout for Benicia Road: 4 to 2

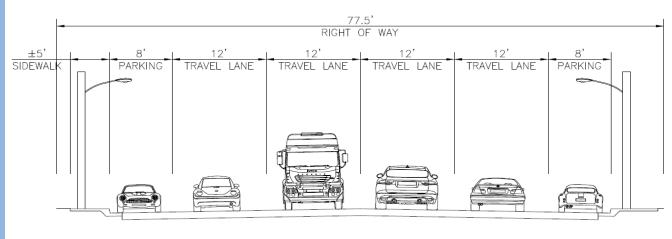


BENICIA RD BEFORE ROAD DIET

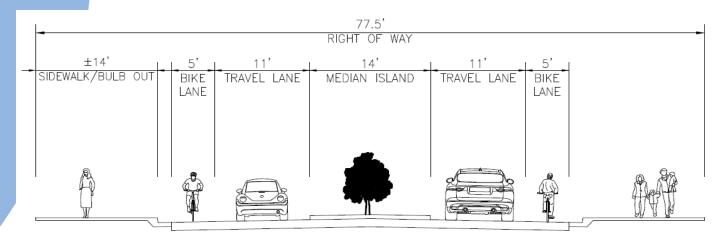




Design Layout of Benicia Road At Crosswalks



BENICIA RD BEFORE ROAD DIET



BENICIA RD AT CROSSWALK
AFTER ROAD DIET



Enhancements for Safety and Comfort

- Expanded sidewalks for improved walkability
- Bike lane additions
- Median refuge lane
- Street parking buffered by the bike lane
- New crosswalks with activated flashing lights
- Enhanced transit stops
- Traffic calming additions to slow speeds





Design Strategies for Traffic Calming

- Goal 1: Slower vehicle speeds
 - Colorized pavement areas at intersections/crosswalks
 - Condensed striping for driver perception
 - Speed limit review
- Goal 2: Improve decision-making by drivers, cyclists, and pedestrians:
 - Median refuge lane for turning movements
 - Reduced lanes simplify movements
 - New shortened crosswalks with flashing light additions



Construction Plans

- Prior to construction, residents will be notified 2 weeks in advance
- Access to residential property and businesses will be maintained as much as possible.
 - Temporary walk ramps will be installed as needed
- Stagger some work with 50/50 frontage builds to ensure accessibility
- Construction noise will be only between 8am to 5pm
- Will work with City of Vallejo and Utility agencies to minimize utilities impact



Accessibility during Construction





Project Status: We're A "Go"

- Anticipate a late-Summer to early-Fall construction start
- Current construction estimate of \$2.4 million
 - Received a \$134,000 Transportation For Clean Air Grant
 - Seeking additional Alternative Transportation Program funds to expand design and build alternatives
- Survey, design, and project delivery underway
- Currently performing Public Outreach for design and construction considerations



Public Input Needed!

We need the following:

- 1. Comments about the concepts
- 2. Input on the interfaces with residences and businesses
- Input on existing conditions that you would like to see changed
- 4. We can meet onsite with you!

Input options:

- 1. Write comments in chat
- Email comments to gcvalladares@solanocounty.com
- Call Gladis Valladares at 707-784-6075 to provide verbal input



Questions?